Prepared by and return to: Jeffrey A. Grebe, Esq. Williams, Parker, Harrison, Dietz & Getzen 200 South Orange Avenue Sarasota, Florida 34236 (941) 366-4800

#### FIRST AMENDMENT TO

#### REAL PROPERTY DEDICATION AGREEMENT

THIS FIRST AMENDMENT TO REAL PROPERTY DEDICATION AGREEMENT is made this 20<sup>th</sup> day of June 2017, by and between THE SCHOOL BOARD OF SARASOTA COUNTY, FLORIDA, a body corporate organized and existing under the Constitution and laws of the State of Florida, whose address is 1960 Landings Blvd, Sarasota, Florida 34231 (hereinafter referred to as "School Board"), and MANASOTA BEACH RANCHLANDS, LLLP, a Florida limited liability limited partnership (hereinafter referred to as "Owner"), whose address is 1900 Summit Tower Boulevard, Suite 500, Orlando, Florida 32810.

### **RECITALS**:

- A. School Board and Owner previously entered into a Real Property Dedication Agreement (the "Dedication Agreement") dated September 20, 2016, and recorded in the Official Records as Instrument #2016136666, Public Records of Sarasota County, Florida.
  - B. The parties wish to amend the Dedication Agreement.

**NOW, THEREFORE,** in consideration of the premises, the mutual covenants contained herein, and other good and valuable considerations, the receipt and sufficiency of which are hereby acknowledged, the parties hereto, intending to be legally bound, hereby agree as follows:

- Words and phrases defined in the Dedication Agreement shall have the same meaning when used in this First Amendment. The terms contained in this First Amendment shall control if in conflict with terms contained in the Dedication Agreement.
- 2. As the result of the Donated Land Conveyance having occurred, Owner is now entitled to, and School Board does hereby transfer to Owner, the Educational System Impact Fee Credit in the amount of \$3,650,000, which credit can now be utilized in accordance with the terms of the Dedication Agreement.
- 3. Owner agrees to continue to use reasonable and diligent efforts to obtain a partial vacation or release from Sarasota County of a portion of a utility easement that currently runs across a part of the Donated Land, which easement is recorded in Official Records Book 2702, Page 2437, Public Records of Sarasota County, Florida.
- 4. All of the Exhibits to the Dedication Agreement are replaced with more legible copies attached hereto.
- 5. Except as modified by this First Amendment, all of the terms and provisions of the Contract are hereby ratified and confirmed, and declared to be in full force and effect.

[REMAINDER OF PAGE INTENTIONALLY LEFT BLANK; SIGNATURE PAGES TO FOLLOW]

**IN WITNESS WHEREOF**, the parties have executed this First Amendment on the day and year as first set forth above.

WITNESSES:	THE SCHOOL BOARD OF SARASOTA COUNTY, FLORIDA
	By:
Signature of Witness #1	By:
Print Name of Witness #1	-
Signature of Witness #2	-
Print Name of Witness #2	-
STATE OF FLORIDA COUNTY OF SARASOTA	
, as Chair of <b>TH</b> body corporate under the laws of the S	knowledged before me this day of June 2017 to E SCHOOL BOARD OF SARASOTA COUNTY, FLORIDA, State of Florida. The above-named person is personally know as identification. If no type of identification is personally known to me.
	Signature of Notary Public
(Notary Seal)	Print Name of Notary Public
	I am a Notary Public of the State of Florida, and my commission expires on
APPROVED FOR LEGAL CONTENT Date: June 4, 2017	
ATTORNEYS FOR THE SCHOOL BOOF SARASOTA COUNTY  By:  Arthur Hardy, Esq.  Matthews Eastmoore  1626 Ringling Blvd., Suite 300  Sarasota, FL 34236	DARD

# **MANASOTA BEACH RANCHLANDS, LLLP,** a Florida limited liability limited partnership

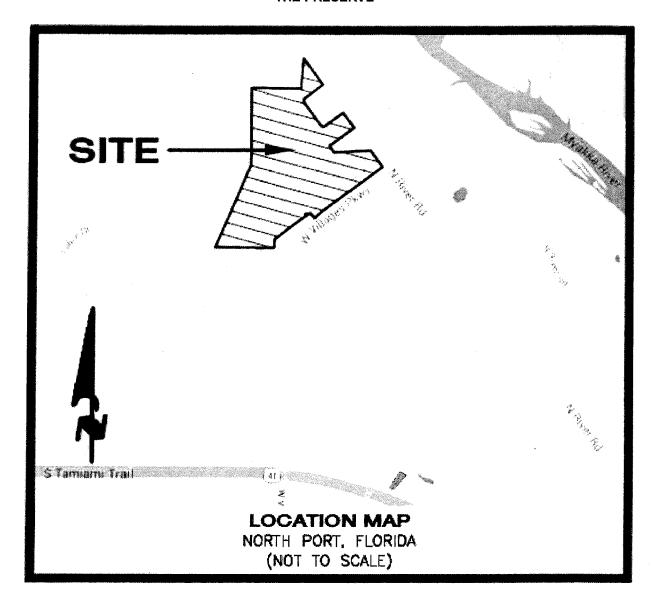
Signature of Witness #1	Ву:	Thomas Ranch Villages GP, LLC, a Delaware limited liability company As its General Partner
Print Name of Witness #1		By: Thomas Ranch Manager, LLC, a Delaware limited liability
Signature of Witness #2		company As its Manager
Print Name of Witness #2		By: Print Name: As its
STATE OF FLORIDA COUNTY OF The foregoing instrument was	s acknowledge	ged before me this day of June 2017, b
MANAGER, LLC, a Delaware limited I RANCH VILLAGES GP, LLC, a Dela- behalf of, MANASOTA BEACH R	liability compa ware limited li RANCHLANDS	of, and on behalf of, THOMAS RANCH eany, as manager of, and on behalf of, THOMAS liability company, as general partner of and of DS, LLLP, a Florida limited liability limited oduced his driver's license as identification.
	Signature of N	Notary Public
(Notary Seal)	Print Name of	of Notary Public
		y Public of the State of Florida, and my expires on

## EXHIBIT "A"

## **LEGAL DESCRIPTION OF THE PROPERTY**

### EXHIBIT "A-1"

#### THE PRESERVE



SHEET <u>1</u> OF <u>2</u>

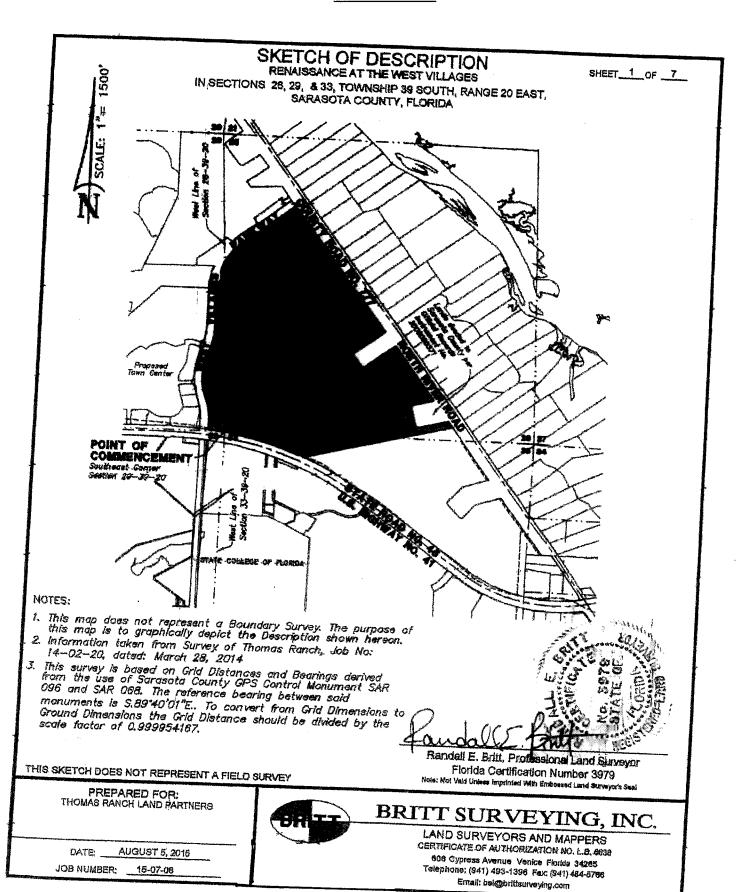
#### LEGAL DESCRIPTION

A PART OF SECTIONS 21, 28 & 29, TOWNSHIP 39 SOUTH, RANGE 20 EAST, CITY OF NORTH PORT, SARASOTA COUNTY, FLORIDA DESCRIBED AS FOLLOWS:

BEGIN AT THE NORTHEAST CORNER OF SECTION 29, TOWNSHIP 39 SOUTH, RANGE 20 EAST, CITY OF NORTH PORT, SARASOTA COUNTY, FLORIDA; THENCE N.03°31'33"E., LEAVING SAID NORTHEAST CORNER OF SECTION 29, TOWNSHIP 39 SOUTH, RANGE 20 EAST, ALONG THE WEST LINE OF SECTION 21, TOWNSHIP 39 SOUTH, RANGE 20 EAST, CITY OF NORTH PORT, SARASOTA COUNTY, FLORIDA, A DISTANCE OF 445.09 FEET TO THE WESTERLY RIGHT OF WAY LINE OF COUNTY ROAD NO. 777 AS PER DEED TO SARASOTA COUNTY PER OFFICIAL RECORDS INSTRUMENT NO.2008060371 PUBLIC RECORDS OF SARASOTA COUNTY, FLORIDA; THENCE ALONG SAID WESTERLY RIGHT OF WAY LINE OF COUNTY ROAD NO. 777, THE FOLLOWING ELEVEN (11) COURSES: (1) THENCE S.36°46'13"E., A DISTANCE OF 481.12 FEET; (2) THENCE S.53°13'47"W., A DISTANCE OF 323.00 FEET TO A POINT ON A CURVE TO THE LEFT, HAVING: A RADIUS OF 53.00 FEET, A CENTRAL ANGLE OF 89°59'49"; A CHORD BEARING OF S.08°13'49"W., AND A CHORD LENGTH OF 74.95 FEET; (3) THENCE ALONG THE ARC OF SAID CURVE, AN ARC LENGTH OF 83.25 FEET; (4) THENCE S.36°46'13"E., A DISTANCE OF 400.00 FEET TO A POINT ON A CURVE TO THE LEFT, HAVING: A RADIUS OF 53.00 FEET, A CENTRAL ANGLE OF 90°00'11"; A CHORD BEARING OF S.81°46'09"E., AND A CHORD LENGTH OF 74.95 FEET; (5) THENCE ALONG THE ARC OF SAID CURVE, AN ARC LENGTH OF 83.25 FEET; (6) THENCE N.53°13'46"E., A DISTANCE OF 323.00 FEET; (7) THENCE S.36°46'12"E., A DISTANCE OF 272.46 FEET; (8) THENCE S.53°13'48"W., A DISTANCE OF 450.58 FEET; (9) THENCE S.36°46'13"E., A DISTANCE OF 114.21 FEET; (10) THENCE N.86°41'40"E., A DISTANCE OF 540.12 FEET; (11) THENCE S.36°46'13"E., A DISTANCE OF 301.28 FEET TO THE NORTHERLY RIGHT OF WAY LINE, OF WEST VILLAGES PARKWAY AS DESCRIBED IN OFFICIAL INSTRUMENT NO. 2008031552 OF THE PUBLIC RECORDS OF SARASOTA COUNTY, FLORIDA, THENCE ALONG SAID NORTHERLY RIGHT OF WAY LINE OF WEST VILLAGES PARKWAY, THE FOLLOWING NINE (9) COURSES: (1) THENCE S.53°10'42"W., A DISTANCE OF 1057.67 FEET TO A POINT ON A CURVE TO THE LEFT, HAVING: A RADIUS OF 1210.00 FEET, A CENTRAL ANGLE OF 09°04'34"; A CHORD BEARING OF S.48°38'26"W., AND A CHORD LENGTH OF 191.47 FEET; (2) THENCE ALONG THE ARC OF SAID CURVE, AN ARC LENGTH OF 191.67 FEET; (3) THENCE N.46°22'16"W., A DISTANCE OF 104.60 FEET; (4) THENCE S.52°27'01"W., A DISTANCE OF 40.16 FEET; (5) THENCE N.35°48'01"W., A DISTANCE OF 27.56 FEET; (6) THENCE S.54°11'59"W., A DISTANCE OF 14.00 FEET; (7) THENCE S.35°48'01"E., A DISTANCE OF 27.99 FEET; (8) THENCE S.52°27'01"W., A DISTANCE OF 584.00 FEET; (9) THENCE S.00°28'49"W., A DISTANCE OF 124.04 FEET TO A POINT ON THE BOUNDARY LINE OF GRAN PARADISO INFRASTRUCTURE PER PLAT BOOK 47, PAGE 5, OF THE PUBLIC RECORDS OF SARASOTA COUNTY, FLORIDA, THENCE ALONG SAID BOUNDARY LINE OF GRAN PARADISO INFRASTRUCTURE, THE FOLLOWING THREE (3) COURSES: (1) THENCE S.89°48'27"W., A DISTANCE OF 878.58 FEET; (2) THENCE N.22°49'39"E., A DISTANCE OF 1319.92 FEET; (3) THENCE N.00°00'00"W., A DISTANCE OF 1128.57 FEET TO THE NORTH LINE OF SECTION 29, TOWNSHIP 39 SOUTH, RANGE 20 EAST, CITY OF NORTH PORT, SARASOTA COUNTY, FLORIDA; THENCE S.89°37'21"E., ALONG SAID NORTH LINE OF SECTION 29, A DISTANCE OF 731.24 FEET TO THE POINT OF BEGINNING.

PARCEL CONTAINS 3,117,109 SQUARE FEET, OR 71.5590 ACRES MORE OR LESS.

SHEET <u>2</u> OF <u>2</u>



SHEET 2 OF 7

RENAISSANCE AT THE WEST VILLAGES IN SECTIONS 28, 29, & 33, TOWNSHIP 39 SOUTH, RANGE 20 EAST, SARASOTA COUNTY, FLORIDA

#### DESCRIPTION:

A part of Section 28, 29, and 33, Township 39 South, Range 20 East, City of North Port, Sarasota County, Florida described as follows:

Commence at the Southeast corner of Section 29, Township 39 South, Range 20 East, City of North Port, Sarasota County, Florida; thence N 02'49'06" W, along the East line of the Southeast Quarter of said Section 29, a distance of 1.94 feet to the northerly line of lands deeded to West Villages Improvement District per Official Records Instrument #2009155882, Public Records of Sarasota County, Florida, for the POINT OF BEGINNING; same being a point on a curve to the left, having: a radius of 5803.58 feet, a central angle of 02°13'01"; a chord bearing of N.81'50'01"W., and a chord length of 224.55 feet; thence along said northerly line of lands described in Official Records Instrument #2009-155882 the following two (2) course: (1) thence along the arc of said curve, an arc length of 224.57 feet; (2) thence S.07'02'39"W., a distance of 12.00 feet to the northerly Right of Way line of U.S. Highway No. 4:1 (State Road No. 45), per order of taking, recorded in Official Records Book 762, Public Records of Sarasota County, Florida same being a point on a curve to the left, having: a radius of 5791.58 feet, a central angle of 00'27'54"; a chord bearing of N.83 10'28 W., and a chord length of 47.00 feet; thence along said northerly Right of Way line, along the arc of said curve, an arc length of 47.00 feet to a point on the East Right of Way Line, of West Villages Parkway as described in Official Instrument No. 2008031552 of the Public Records of Sarasota County, Florida, same being a point on a curve to the right, having: a radius of 30.00 feet, a central angle of 26.51'47"; a chord bearing of N.12°55'28"W., and a chord length of 13.94 feet; thence along said East Right of Way Line of West Villages Parkway the following eleven (11) courses: (1) thence along the arc of said curve, an arc length of 14.07 feet; (2) thence N.00'30'25"E., a distance of 103.88 feet to a point on a curve to the left, having: a radius of 1208.00 feet, a central angle of 21'31'38"; a chord bearing of N.10°15'23"W., and a chord length of 451.20 feet; (3) thence along the arc of sald curve, an arc length of 453.87 feet to a point on a reverse curve to the right, having: a radius of 1082.00 feet, a central angle of 43'18'19"; a chord bearing of N.00'37'57"E., and a chord length of 798.47 feet; (4) thence along the arc of said curve, an arc length of 817.80 feet to a point on a reverse curve to the left, having: a radius of 1210.00 feet, a central angle of 22°18'43"; a chord bearing of N.11'07'45"E., and a chord length of 468.22 feet; (5) thence along the arc of said curve, an arc length of 471.19 feet; (6) thence N.00'01'36"M., a distance of 711.61 feet to a point on a curve to the right, having: a radius of 176.00 feet, a central angle of 40°23'37"; a chord bearing of N.20'10'13"E., and a chard length of 121.53 feet; (7) thence along the arc of said curve, an arc length of 124.08 feet to a point on a reverse curve to the left, having: a radius of 114.00 feet, a central angle of 62°05'25"; a chord bearing of N.09'19'19"E., and a chord length of 117.58 feet; (8) thence along the arc of said curve, an arc length of 123.54 feet to a point on a reverse curve to the right, having: a radius of 145.00 feet, a central angle of 40'38'49"; a chord bearing of N.01'23'59"W., and a chord length of 100.72 feet; (9) thence along the arc of said curve, an arc length of 102.87 feet to a point on a compound curve to the right, having: a radius of 1082.00 feet, a central angle of 34'15'18"; a chord bearing of N.36°03'04"E., and a chord length of 637.29 feet; (10) thence along the arc of said curve, an arc length of 646.88 feet; (11) thence N.53\*10'42"E., a distance of 1057.56 feet to the westerly Right of Way line of County Road No. 777 as per deed to Sarasota County per Official Records Instrument No.2008060371 Public Records of Sarasota County, Florida; thence along said westerly

DESCRIPTION CONTINUED ON SHEET 3 OF 7

THIS SKETCH DOES NOT REPRESENT A FIELD SURVEY

PREPARED FOR: THOMAS RANCH LAND PARTNERS



## BRITT SURVEYING, INC.

LAND SURVEYORS AND MAPPERS CERTIFICATE OF AUTHORIZATION NO. L.B. 6638

808 Cypress Avenue Venice Florida 34285 Telephone: (941) 493-1398 Fax: (941) 484-5766 Email: bsi@brittsurveying.com

DATE: AUGUST 5, 2015

SHEET\_3 OF \_7

RENAISSANCE AT THE WEST VILLAGES IN SECTIONS 28, 29, & 33, TOWNSHIP 39 SOUTH, RANGE 20 EAST, SARASOTA COUNTY, FLORIDA

### DESCRIPTION CONTINUED FROM SHEET 2 OF 7

Right of Way line of County Road No. 777, the following thirteen (13) courses: (1) thence S.36°46'13"E., a distance of 2707.22 feet; (2) thence S.53°13'47"W., a distance of 630.20 feet to a point on a curve to the left, having: a radius of 49.80 feet, a central angle of 90°00'00"; a chord bearing of S.08°13'50"W., and a chord length of 70.43 feet; (3) thence along the arc of said curve, an arc length of 78.22 feet; (4) thence S.36\*46'12"E., a distance of 214.73 feet to a point on a curve to the left, having: a radius of 49.80 feet, a central angle of 90°00'02"; a chord bearing of S.81°46'15"E., and a chord length of 70.43 feet; (5) thence along the arc of said curve, an arc length of 78.22 feet; (6) thence N.53'13'48"E., a distance of 630.20 feet; (7) thence S.36'46'13"E., a distance of 1173.94 feet; (8) thence S.75.53'29"W., a distance of 351.43 feet to a point on a curve to the left, having: a radius of 55.00 feet, a central angle of 91.53'04"; a chord bearing of \$.29.56'46"W., and a chord length of 79.06 feet; (9) thence along the arc of said curve, an arc length of 88.21 feet; (10) thence S.16°00°17"E., a distance of 306.75 feet to a point on a curve to the left, having: a radius of 55.01 feet, a central angle of 88°55'47"; a chord bearing of 5.60°28'34"E., and a chord length of 77.06 feet; (11) thence along the arc of said curve; an arc length of 85.38 feet; (12) thence N.75'36'47"E., a distance of 513.37 feet; (13) thence S.36'46'13"E., a distance of 125.11 feet; thence 5.76'14'16"W., leaving said westerly Right of Way line of County Road No. 777, a distance of 2609.01 feet to said northerly Right of Way line of U.S. Highway No. 41, same being a point on a curve to the left, having: a radius of 5791.58 feet, a central angle of 00°06'12"; a chord bearing of N.66°50'39"W., and a chord length of 10.45 feet; thence along said northerly Right of Way line U.S. Highway No. 41, the following five (5) courses; (1) thence along the arc of said curve, an arc length of 10.45 feet; (2) thence N.23'06'15"E, a distance of 16.00 feet to a point on a curve to the left, having: a radius of 5807.58 feet, a central angle of 00°45'12"; a chord bearing of N.67'16'21"W., and a chord length of 76.37 feet; (3) thence along the arc of said curve, an arc length of 76.37 feet; (4) thence \$.22\*21'03"W., a distance of 16.00 feet to a point on a curve to the left, having: a radius of 5791.58 feet, a central angle of 10:52'04"; a chord bearing of N.73'05'00"W., and a chord length of 1096.90 feet; (5) thence along the arc of said curve, an arc length of 1098.54 feet to the boundary of said lands deeded to West Villages Improvement District per Official Records Instrument #2009155882; thence along said boundary of lands described in Official Records Instrument #2009155882, the following Two (2) courses: (1) N.11 28'58"E., a distance of 12.00 feet to a point on a curve to the left, having: a radius of 5803.58 feet, a central angle of 02°12'28"; a chord bearing of N.79'37'16"W., and a chord length of 223.63 feet; (2) thence along the arc of said curve, an arc length of 223.64 feet to the POINT OF BEGINNING.

Parcel contains 10,782,677 Square Feet, or 247.5362 Acres more or less

THIS SKETCH DOES NOT REPRESENT A FIELD SURVEY

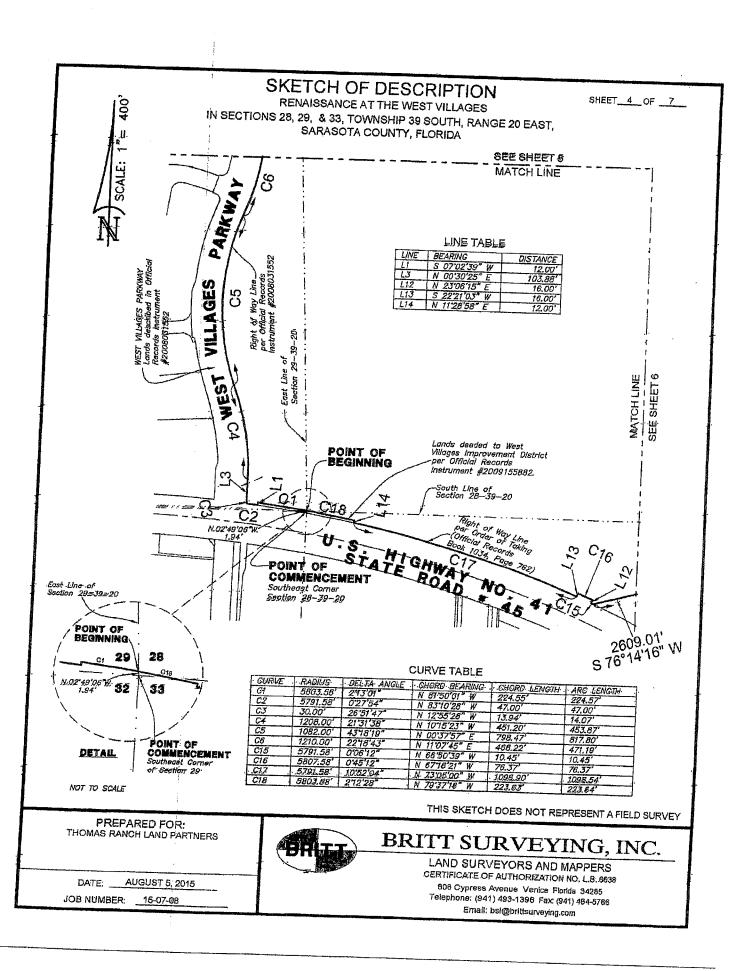
PREPARED FOR: THOMAS RANCH LAND PARTNERS

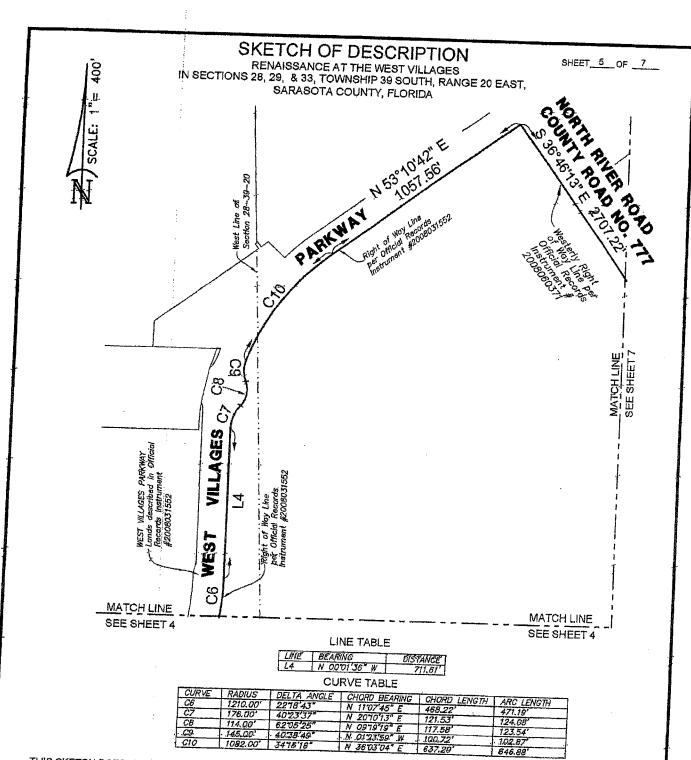


## BRITT SURVEYING, INC.

LAND SURVEYORS AND MAPPERS CERTIFICATE OF AUTHORIZATION NO. L.B. 6638 608 Cypress Avenue Ventos Florids 34295 Telephone: (941) 493-1396 Fax: (941) 484-5766 Email: bsi@brittsurveying.com

DATE: AUGUST 5, 2015





THIS SKETCH DOES NOT REPRESENT A FIELD SURVEY

PREPARED FOR: THOMAS RANCH LAND PARTNERS

BALL

# BRITT SURVEYING, INC.

LAND SURVEYORS AND MAPPERS CERTIFICATE.OF AUTHORIZATION NO. L.B. 6638 806 Cypress Avenue Venice Florida 34285 Telephone: (941) 493-1396 Fax: (941) 484-5766 Email: bsl@brittsurveying.com

DATE: AUGUST 5, 2015

SHEET\_ 6\_ OF \_ 7

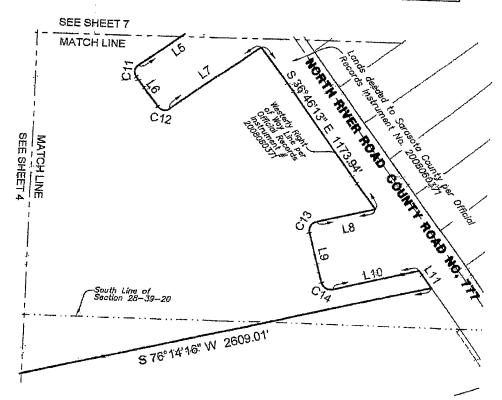
RENAISSANCE AT THE WEST VILLAGES IN SECTIONS 28, 29, & 33, TOWNSHIP 39 SOUTH, RANGE 20 EAST, SARASOTA COUNTY, FLORIDA

#### LINE TABLE

LINE	BEARING	DISTANCE
L5	S 5373'47" W	630.20'
L6	S 36'46'12" E	214.73'
17	N 5373'48" E	630,20
LB	S 75'53'29" W	351.43'
L9	S 16'00'17" E	308.75
L10	N 75'36'47" E	513.37
L11	S 36"46"13" E	725,17

#### **CURVE TABLE**

CURVE RADII		CHORD BEARING	CHORD LENGTH	
C11 49.80	1 00 00	S 0873'50" W	CHORD LENGTH	ARC LENGTH
C12 49.80	000002	S 81'46'15" E	70.43'	78.22' 78.22'
C13 55.00	410004	S 29'56'46" W	79.06'	88.21'
1.00.01	88'55'47"	. S 60'28'34" E	. 77.06'	85.38'



THIS SKETCH DOES NOT REPRESENT A FIELD SURVEY

PREPARED FOR: THOMAS RANCH LAND PARTNERS

# BRITT SURVEYING, INC.

LAND SURVEYORS AND MAPPERS CERTIFICATE OF AUTHORIZATION NO. L.B. 6698 806 Cypress Avenue Venice Florida 34285 Telephone: (941) 493-1396 Fax (941) 484-5766

Email: bsl@brittsurveying.com

DATE: AUGUST 5, 2016

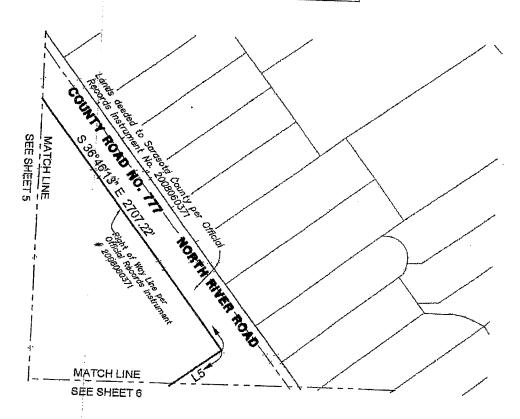
SHEET 7 OF 7

SCALE: 1" = 40(

RENAISSANCE AT THE WEST VILLAGES IN SECTIONS 28, 29, & 33, TOWNSHIP 39 SOUTH, RANGE 20 EAST, SARASOTA COUNTY, FLORIDA

LINE TABLE

		_
LINE	BEARING	DISTANCE
L5	-5-5373'47" W	630,20



THIS SKETCH DOES NOT REPRESENT A FIELD SURVEY

PREPARED FOR: THOMAS RANCH LAND PARTNERS

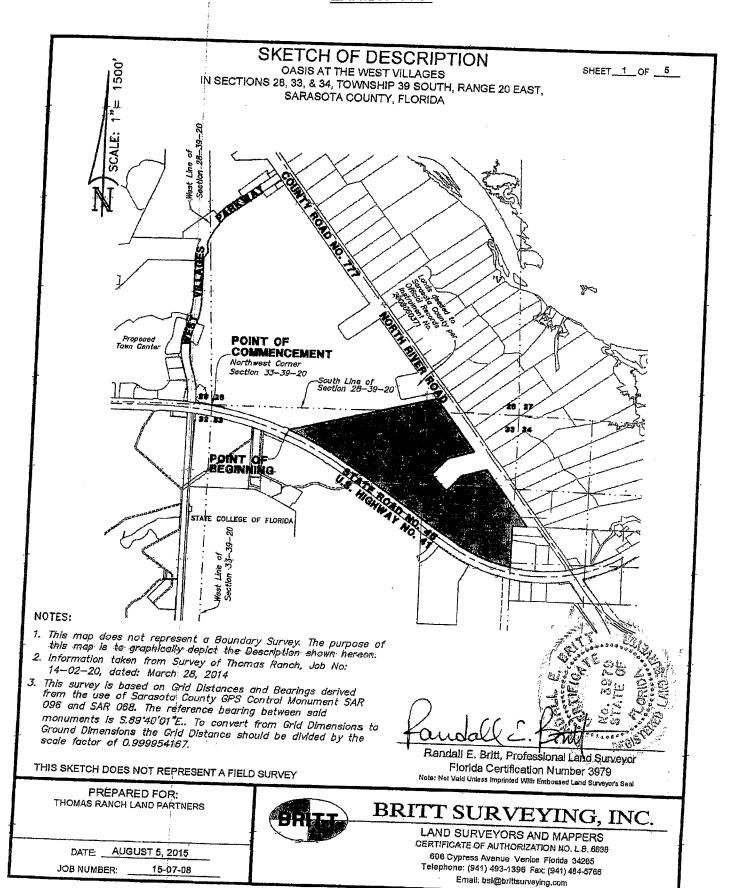
BRITT

BRITT SURVEYING, INC.

LAND SURVEYORS AND MAPPERS CERTIFICATE OF AUTHORIZATION NO. L.B. 8638 606 Cypress Avenue Venice Florida 34285 Telephone: (941) 493-1396 Fax: (941) 484-5766 Email: psi@brittsurveying.com

DATE: AUGUST 5, 2015

#### EXHIBIT "A-3"



SHEET 2 OF 5

OASIS AT THE WEST VILLAGES
IN SECTIONS 28, 33, & 34, TOWNSHIP 39 SOUTH, RANGE 20 EAST,
SARASOTA COUNTY, FLORIDA

#### DESCRIPTION:

A part of Sections 28, 33, & 34, Township 39 South, Range 20 East, City of North Port, Sarasota County, Florida, described as follows:

Commence at the Northwest corner of Section 33, Township 39 South, Range 20 East, City of North Port, Sarasota County, Florida; thence 5.00'30'20"W., along the West line of the Northwest Quarter of said Section 33, a distance of 390,93 feet; thence S.89'29'40'E., perpendicular to said West line, a distance of 1350.22 feet to the POINT OF BEGINNING, same being a point on the northerly Right of Way line of U.S. Highway No. 41 (State Road No. 45), per order of taking recorded in Official Records Book 1034, at Page 762, Public records of Sarasota County, Florida; thence N.76'14'16"E., a distance of 2609.01 feet to the westerly right of way line of County Road No. 777 as per deed to Sarasota County per Official Records Instrument No. 2008060371 Public Records of Sarasota County, Florida; thence along sold westerly Right of Way line per Official Records Instrument No. 2008060371; the following ten (10) courses: (1) thence 5.36 46 13 E., a distance of 1142.65 feet; (2) thence S.73'00'34"W., a distance of 437.32 feet to a point on a curve to the left, having: a radius of 154.99 feet, a central angle of 31'41'04"; a chord bearing of 5.57'10'04"W., and a chord length of 84.62 feet; (3) thence along the arc of said curve, an arc length of 85.71 feet; (4) thence S.41'19'36"W., a distance of 302.82 feet to a point on a curve to the left, having: a radius of 50.00 feet, a central angle of 83'48'06"; a chord bearing of 5.00'34'31"E., and a chord length of 66.78 feet; (5) thence along the arc of said curve, an arc length of 73.13 feet; (6) thence 5.42°23'22"E., a distance of 296.77 feet to a point on a curve to the left, having: a radius of 49.00 feet, a central angle of 96°58'34"; a chord bearing of N.89°07'21"E., and a chord length of 73.38 feet; (7) thence along the arc of said curve, an arc length of 82.94 feet; (8) thence N.40°38'04"E., a distance of 308.73 feet; (9) thence N.73'00'35"E., a distance of 469.59 feet; (10) thence S.36'46'13"E., a distance of 1250.51 feet to the South line of the North Half of the Southwest Quarter of the Northwest Quarter of Section 34, Township 39 South, Range 20 East, Sarasota County, Florida; thence N.89'48'19'W., along said South line, a distance of 261.41 feet; thence S.00'13'37"W., along the West line of the Southwest Quarter of the Northwest Quarter of said Section 34, a distance of 740.48 feet to said northerly Right of Way line of U.S. Highway No. 41, same being a point on a curve to the right, having: a radius of 2807.73 feet, a central angle of 24'13'02"; a chord bearing of N.66'29'02"W., and a chord length of 1177.92 feet; thence along said northerly Right of Way line of U.S. Highway No. 41, the following seven (7) courses: (1) thence along the arc of said curve, an arc length of 1186.74 feet; (2) thence N.54°22'31"W., a distance of 2172.53 feet to a point on a curve to the left, having: a radius of 5791.58 feet, a central angle of 03°43'16"; a chord bearing of N.56°14'10"W., and a chord length of 376.08 feet; (3) thence along the arc of said curve, an arc length of 376.14 feet; (4) thence N.31°53'06"E., a distance of 16.00 feet thence with a curve to the left, having: a radius of 5807.58 feet, a central angle of 00°30'09"; a chord bearing of N.58'20'53"W., and a chord length of 50.95 feet; (5) thence along the arc of said curve, an arc length of 50.95 feet; (6) thence 5.31'21'44"W, a distance of 16.00 feet thence with a curve to the left, having: a radius of 5791.58 feet, a central angle of 08'11'36"; a chord bearing of N.62'41'45"W., and a chord length of 827.49 feet; (7) thence along the arc of said curve, an arc length of 828.20 feet to the POINT OF BEGINNING.

Parcel contains 4,909,963 Square Feet, or 112.7172 Acres more or less

THIS SKETCH DOES NOT REPRESENT A FIELD SURVEY

PREPARED FOR: THOMAS RANCH LAND PARTNERS



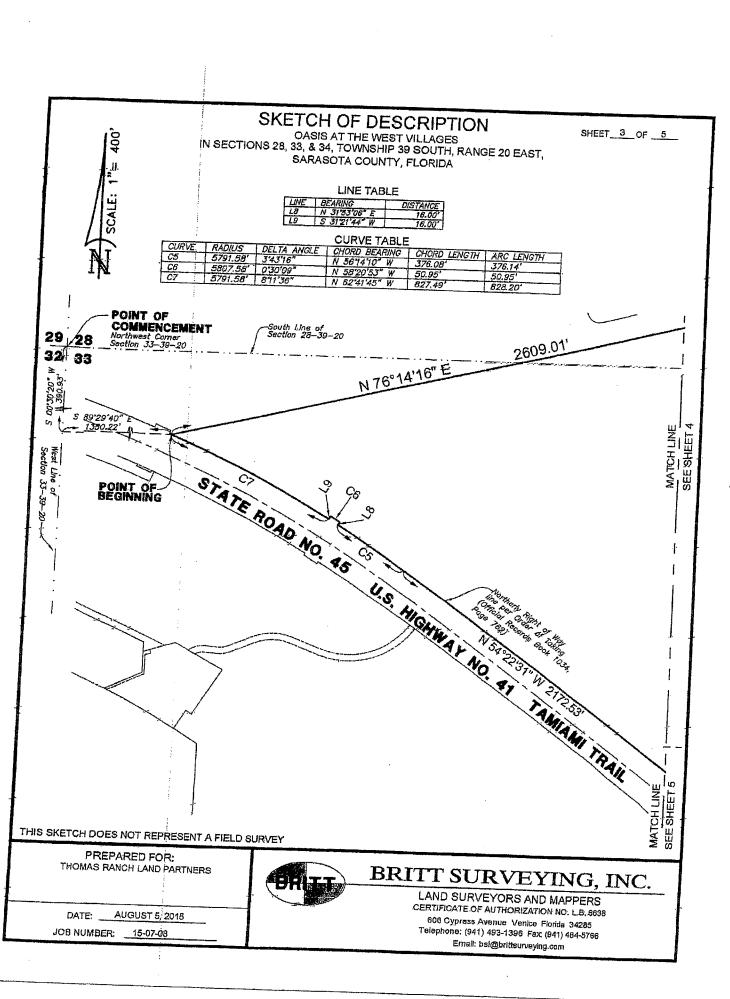
## BRITT SURVEYING, INC.

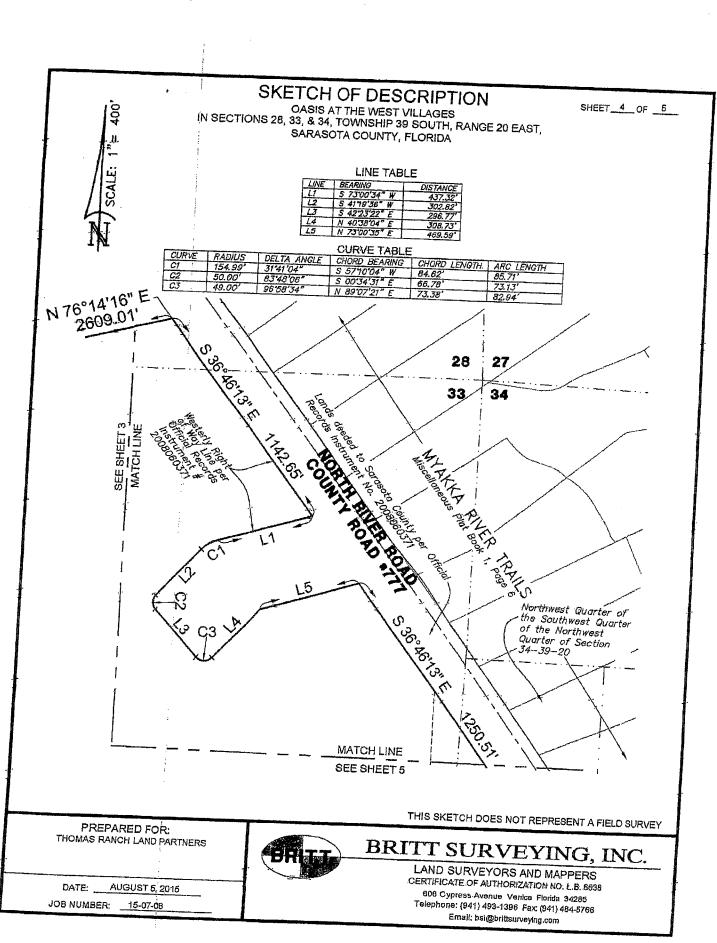
LAND SURVEYORS AND MAPPERS CERTIFICATE OF AUTHORIZATION NO. L.B. 6638 606 Cypress Avenue Venice Fforida 34285 Telephone: (941) 493-1396 Fax: (941) 484-5766 Email: bsl@brittsurveying.com

DATE: AUGUST 5, 2015

JOB NUMBER:

15-07-08





SCALE: 1" 400°

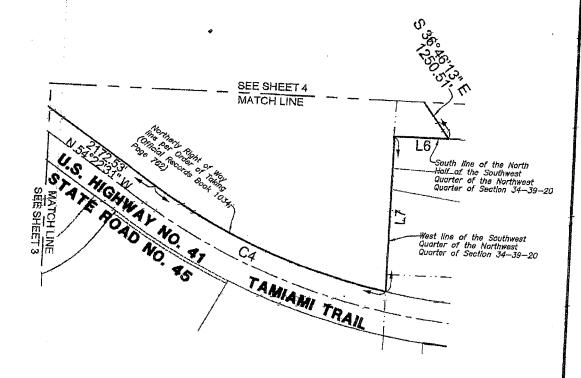
# SKETCH OF DESCRIPTION OASIS AT THE WEST VILLAGES

OASIS AT THE WEST VILLAGES IN SECTIONS 28, 33, & 34, TOWNSHIP 39 SOUTH, RANGE 20 EAST, SARASOTA COUNTY, FLORIDA SHEET 5 OF 5

LINE TABLE

LINE	0545016	
LIIVE	BEARING	DISTANCE
LO	N 89'48'19" W	261 41
1.7	5 0073'37" W	740.48

CONVE RADIUS DELTA ANGLE CHORD BEARING CHORD LENGTH ARC LENGTH C4 2807.73' 24'13'02" N 66'29'02" W 1177.92' 1386 74'	OURSE TENE	CURVE TABLE		
N 66"29"02" W 1177.92' 1186 74'		DELTA ANGLE   CHORD BEARING	CHORD LENGTH	APC LENGTH
	2007.73	2473'02"   N 66'29'02" W	1177.92'	1186.74'



THIS SKETCH DOES NOT REPRESENT A FIELD SURVEY

PREPARED FOR: THOMAS RANCH LAND PARTNERS

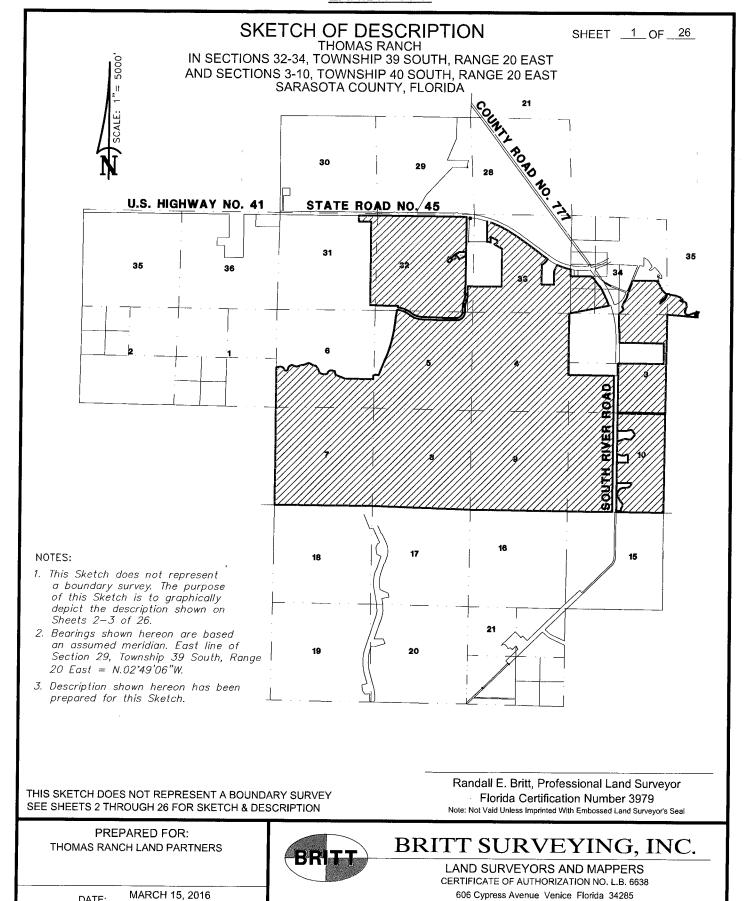


# BRITT SURVEYING, INC.

LAND SURVEYORS AND MAPPERS CERTIFICATE OF AUTHORIZATION NO. L.B. 6638

608 Cypress Avenue Venice Florida 34265 Telephone: (941) 493-1396 Fex: (941) 484-5766 Email: bsl@brittsurveying.com

DATE: AUGUST 5, 2015



Telephone: (941) 493-1396 Fax: (941) 484-5766

Email: bsi@brittsurveying.com

DATE:

JOB NUMBER:

16-03-16

#### DESCRIPTION:

LANDS LOCATED IN TOWNSHIP 39 SOUTH, RANGE 20 EAST, SARASOTA COUNTY, FLORIDA:

All of Section 31, less and except the following:

The right—of—way for U.S. Highway No. 41 (State Road No. 45), pursuant to Order of Taking recorded in Official Records Book 1039, Page 762, of the Public Records of Sarasota County, Florida; Lands conveyed to DiVosta & Company, Inc, recorded in Official Records Instrument No. 2003259292, of the Public Records of Sarasota County, Florida.

All of Section 32, Less and Except the following:

West Villages Parkway as described in Official Records Instrument No.: 2007188871; 2009155882; 2010059621; and 2013134805, of the Public Records of Sarasota County, Florida, less and except the following:

The right—of—way for U.S. Highway No. 41 (State Road No. 45), pursuant to Order of Taking recorded in Official Records Book 1039, Page 762, of the Public Records of Sarasota County, Florida;

Lands conveyed to Sarasota County Public Hospital District, recorded in Official Records Instrument No. 2015141220, of

the Public Records of Sarasota County, Florida; Lands conveyed to DiVosta and Company, Inc. recorded in Official Records Instrument No. 2003259292, of the Public

Records of Sarasota County, Florida;

That portion conveyed to the District Board of Trustees of Manatee Junior College, recorded in Official Records Book 1571, Page 2172, of the Public Records of Sarasota County, Florida.

All of Section 33, lying South of U.S. Highway No. 41 (State Road No. 45), less and except the following: The right—of—way for U.S. Highway No. 41 (State Road No. 45), pursuant to Order of Taking recorded in Official Records Book 1039, Page 762, of the Public Records of Sarasota County, Florida;

That portion of lands conveyed to the District Board of Trustees of Manatee Junior College, recorded in Official Records Book 1571, Page 2172, of the Public Records of Sarasota County, Florida;

Lands conveyed to County of Sarasota in Official Records Book 2389, Page 528 of the Public Records of Sarasota

Lands conveyed to John H. Nevins, as Bishop of the Diocese of Venice, recorded in Official Records Instrument No. 1998166154, of the Public Records of Sarasota County, Florida;

Lands conveyed to West Villages Improvement District in Official Records Instrument No. 2005281157 of the Public Records of Sarasota County, Florida;

Lands conveyed to Sarasota County Public Hospital District, recorded in Official Records Instrument No. 2015141220, of the Public Records of Sarasota County, Florida;

The Southwest 1/4 of Section 34, lying West of County Road No. 777, less and except the following: The North 1/2 of the NW 1/4 of the SW 1/4; The maintained right-of-way of South River Road (County Road No.

The right—of—way for COUNTY ROAD NO. 777 (as realigned), pursuant to Order of Taking recorded in Official Records Book 2679, Page 2750, of the Public Records of Sarasota County, Florida;

Lands conveyed to Sarasota County, recorded in Official Records Instrument No. 1999111833, of the Public Records of Sarasota County, Florida;

Lands conveyed to River Road Office Park, Inc., recorded in Official Records Instrument No. 2000002794, of the Public Records of Sarasota County, Florida;

Lands conveyed to Sarasota County, recorded in Official Records Instrument No. 2008060371, of the Public Records of Sarasota County, Florida;

Lands conveyed to West Villages Improvement District recorded in Official Records Instrument No. 2011005442, of the Public Records of Sarasota County, Florida.

The South 1/2 of Section 34, lying West of the Myakka River, and easterly of County Road No. 777, less and except the following:

The NW 1/4 of the NE 1/4 of the SW 1/4;

The maintained right-of-way of South River Road (County Road No. 777);

The right—of—way for County Road No. 777 (as realigned), pursuant to Order of Taking recorded in Official Records Book 2679, Page 2750, of the Public Records of Sarasota County, Florida;

Lands conveyed to Sarasota County, recorded in Official Records Instrument No. 1999111833, of the Public Records of Sarasota County, Florida;

Lands conveyed to River Road Office Park, Inc., recorded in Official Records Instrument No. 2000002794, of the Public Records of Sarasota County, Florida;

Lands conveyed to Sarasota County, recorded in Official Records Instrument No. 2008060371 of the Public Records of Sarasota County, Florida;

Lands conveyed to West Villages Improvement District recorded in Official Records Instrument No. 2011005442, of the Public Records of Sarasota County, Florida.

All of Section 35, lying West of the Myakka River.

THIS SKETCH DOES NOT REPRESENT A BOUNDARY SURVEY SEE SHEETS 2 THROUGH 26 FOR SKETCH & DESCRIPTION

**CONTINUED ON PAGE 3 OF 26** 

PREPARED FOR: THOMAS RANCH LAND PARTNERS



### BRITT SURVEYING, INC.

LAND SURVEYORS AND MAPPERS CERTIFICATE OF AUTHORIZATION NO. L.B. 6638

606 Cypress Avenue Venice Florida 34285 Telephone: (941) 493-1396 Fax: (941) 484-5766 Email: bsi@brittsurveying.com

MARCH 15, 2016

DATE: \_ JOB NUMBER:

16-03-16

SHEET \_3\_OF \_26

**DESCRIPTION: CONTINUED** 

LANDS LOCATED IN TOWNSHIP 40 SOUTH, RANGE 20 EAST, SARASOTA COUNTY, FLORIDA:

The East Half of Section 3, less and except the following:

Lands conveyed to the County of Sarasota for East River Road right-of-way, recorded in Deed Book 168, Page 240 of the Public Records of Sarasota County, Florida;

The right-of-way for COUNTY ROAD NO. 777 (as realigned), pursuant to Order of Taking recorded in Official Records

Book 2679, Page 2750, of the Public Records of Sarasota County, Florida;

Lands conveyed to Sarasota County, recorded in Official Records Instrument No. 2008060371 and 2008060374, of the

Public Records of Sarasota County, Florida; Lands conveyed to West Villages Improvement District, recorded in Official Records Instrument No. 2009021691, of the

Public Records of Sarasota County, Florida.

The West Half of Section 3, less and except the following:

The right-of-way for COUNTY ROAD NO. 777 (as realigned), pursuant to Order of Taking recorded in Official Records

Book 2679, Page 2750, of the Public Records of Sarasota County, Florida;

Lands conveyed to River Road Office Park, Inc., recorded in Official Records Instrument No. 2000002794, of the Public Records of Sarasota County, Florida;

Lands conveyed to Sarasota County, recorded in Official Records Instrument No. 2008060371 and 2008060374, of the Public Records of Sarasota County, Florida;

Lands conveyed to West Villages Improvement District, recorded in Official Records Instrument No. 2009021691, of the Public Records of Sarasota County, Florida.

All of Section 4, less and except the following:

Lands conveyed to River Road Office Park, Inc., recorded in Official Records Instrument No. 2000002794, of the Public Records of Sarasota County, Florida.

All of Section 5, less and except the following:

Lands conveyed to DiVosta Homes, L.P., recorded in Official Records Instrument No. 2004012753, of the Public Records

of Sarasota County, Florida; Lands conveyed to West Villages Improvement District, recorded in Official Records Instrument No. 2007188871, of the Public Records of Sarasota County, Florida;

All of Section 6, less and except the following:

Lands conveyed to DiVosta Homes, L.P., recorded in Official Records Instrument No. 2004012753, of the Public Records of Sarasota County, Florida.

All of Section 7;

All of Section 8;

All of Section 9.

All of Section 10, Township 40 South, Range 20 East, Sarasota County, Florida, less and except the following: Lands conveyed to the Sarasota County, recorded in Deed Book 168, Page 240 of the Public Records of Sarasota

Lands conveyed to Sarasota County, recorded in Official Records Instrument No. 2008060371 and 2008060374, of the Public Records of Sarasota County, Florida.

THIS SKETCH DOES NOT REPRESENT A BOUNDARY SURVEY SEE SHEETS 2 THROUGH 26 FOR SKETCH & DESCRIPTION

MARCH 15, 2016

CONTINUED FROM PAGE 2 OF 26

PREPARED FOR: THOMAS RANCH LAND PARTNERS



## BRITT SURVEYING, INC.

LAND SURVEYORS AND MAPPERS CERTIFICATE OF AUTHORIZATION NO. L.B. 6638

606 Cypress Avenue Venice Florida 34285 Telephone: (941) 493-1396 Fax: (941) 484-5766 Email: bsi@brittsurveying.com

JOB NUMBER: 16-03-16

DATE:

SHEET \_4 OF \_26

51


2

MATCHLINE

L50

**THOMAS RANCH** IN SECTIONS 32-34, TOWNSHIP 39 SOUTH, RANGE 20 EAST AND SECTIONS 3-10, TOWNSHIP 40 SOUTH, RANGE 20 EAST SARASOTA COUNTY, FLORIDA

U.S. HIGHWAY NO. 41 STATE ROAD NO. 45



South Right of Way Line per Order of Taking in O.R.B. 1039, Page 762

664.68 N89°38'31"W

L49

#### LINE TABLE

LINE	BEARING	DISTANCE
L49	S83°55'53"E	100.50'
L50	S89°38'31"E	75.25'
L51	N84°38'51"E	100.50'
L52	S89*38'31"E	199.89'
L53	N86°55'21"E	100.12'
L112	N01°05'02"F	330.03

#### NOTES:

- 1. This Sketch does not represent a boundary survey. The purpose of this Sketch is to graphically depict the description shown on Sheets 2-3 of 26.
- 2. Bearings shown hereon are based an assumed meridian. East line of Section 29, Township 39 South, Range  $20 \; East = N.02^{\circ}49'06''W.$
- 3. Description shown hereon has been prepared for this Sketch.

SEE SHEET 5 SEE SHEETS 2 THROUGH 26 FOR SKETCH & DESCRIPTION

MATCH LINE

4550.46

N00°14'5.

PREPARED FOR: THOMAS RANCH LAND PARTNERS

## BRITT SURVEYING, INC.

LAND SURVEYORS AND MAPPERS CERTIFICATE OF AUTHORIZATION NO. L.B. 6638

606 Cypress Avenue Venice Florida 34285 Telephone: (941) 493-1396 Fax: (941) 484-5766 Email: bsi@brittsurveying.com

MARCH 15, 2016 DATE:


JOB NUMBER:

16-03-16

THIS SKETCH DOES NOT REPRESENT A BOUNDARY SURVEY

IN SECTIONS 32-34, TOWNSHIP 39 SOUTH, RANGE 20 EAST AND SECTIONS 3-10, TOWNSHIP 40 SOUTH, RANGE 20 EAST SARASOTA COUNTY, FLORIDA

SHEET \_5\_ OF \_26\_



#### NOTES:

- 1. This Sketch does not represent a boundary survey. The purpose of this Sketch is to graphically depict the description shown on Sheets 2-3 of 26.
- 2. Bearings shown hereon are based an assumed meridian. East line of Section 29, Township 39 South, Range  $20 \; East = N.02^{\circ}49'06''W.$
- 3. Description shown hereon has been prepared for this Sketch.

#### LINE TABLE

LINE	BEARING	DISTANCE
L53	N86°55'21"E	100.12'
L54	S89*38'31"E	524.70'
L55	S80°32'48"E	101.22'
L56	S89*38'31"E	75.10'
L57	N81°16'04"E	101.27'
L58	S80°33'06"E	101.27'
L59	S89*38'31"E	74.92'
L60	N81*15'29"E	101.16'
1.61	S89*38'31"F	338 33'

THIS SKETCH DOES NOT REPRESENT A BOUNDARY SURVEY

SEE SHEETS 2 THROUGH 26 FOR SKETCH & DESCRIPTION

PREPARED FOR: THOMAS RANCH LAND PARTNERS



## BRITT SURVEYING, INC.

LAND SURVEYORS AND MAPPERS CERTIFICATE OF AUTHORIZATION NO. L.B. 6638

606 Cypress Avenue Venice Florida 34285 Telephone: (941) 493-1396 Fax: (941) 484-5766 Email: bsi@brittsurveying.com

MARCH 15, 2016 DATE: 16-03-16 JOB NUMBER:

DESCRIPTION SHEET <u>6</u> OF <u>26</u>

IN SECTIONS 32-34, TOWNSHIP 39 SOUTH, RANGE 20 EAST AND SECTIONS 3-10, TOWNSHIP 40 SOUTH, RANGE 20 EAST SARASOTA COUNTY, FLORIDA

**A** SCALE: 1"= 500'

SEE SHEET 4

MATCH LINE

East Line of Section 37–39–20
West Line of Section 37–39–20
Section 37–39–20

#### NOTES:

- This Sketch does not represent a boundary survey. The purpose of this Sketch is to graphically depict the description shown on Sheets 2-3 of 26.
- Bearings shown hereon are based an assumed meridian. East line of Section 29, Township 39 South, Range 20 East = N.02\*49'06"W.
- 3. Description shown hereon has been prepared for this Sketch.

N89°05'35"W 1251.87

\_\_Si

\_South Line of | Section 32-39-20

6 5

31 32

L111-

-South Line of 3 Section 31—39—20

**MATCHLINE** 

C102 C74 AGES PARKWAY

N87° 40'52"W

C73

#### LINE TABLE

	LINE	BEARING	DISTANCE
	L110	N07°05'12"E	704.37'
i	L111	S89°54'47"W	259.05'

#### CURVE TABLE

CURVE	RADIUS	DELTA ANGLE	CHORD BEARING	CHORD LENGTH	ARC LENGTH
C66	2999.79	06*41'53"	N10°26'08"E	350.49'	350.69'
C67	2999.79	01°46'06"	N17*10'25"E	92.58'	92.58'
C73	1210.00'	37*00'06"	N69°29'57"W	767.91'	781,42'
C74	1082.00'	23*17'32"	N62'38'40"W	436.84'	439.86'
C76	1210.00'	23'18'04"	S62*38'56"E	488.70'	492,09'
C77	1082.00	37°00'06"	S69*29'57"E	686.68'	698.76
C101	1210.00'	12'40'31"	N80*38'14"W	267.14'	267.69
C102	1082.00'	13*23'26"	N80*59'09"W	252.30'	252.87'

SEE SHEETS 2 THROUGH 26 FOR SKETCH & DESCRIPTION

THIS SKETCH DOES NOT REPRESENT A BOUNDARY SURVEY

PREPARED FOR: THOMAS RANCH LAND PARTNERS

BRITT

## BRITT SURVEYING, INC.

LAND SURVEYORS AND MAPPERS CERTIFICATE OF AUTHORIZATION NO. L.B. 6638

606 Cypress Avenue Venice Florida 34285 Telephone: (941) 493-1396 Fax: (941) 484-5766 Email: bsi@brittsurveying.com

JOB NUMBER: 16

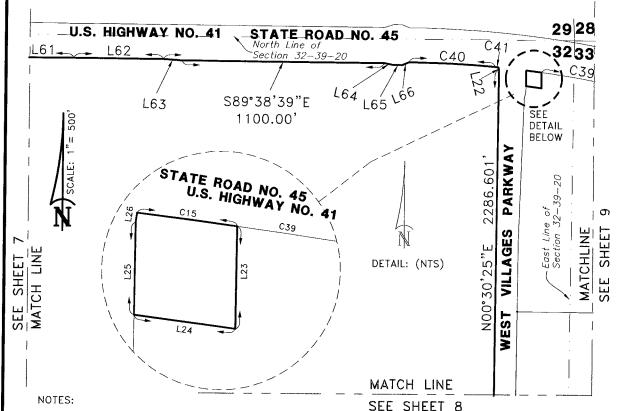
DATE: .

16**-**03-16

MARCH 15, 2016

SHEET \_ 7 OF \_ 26

IN SECTIONS 32-34, TOWNSHIP 39 SOUTH, RANGE 20 EAST AND SECTIONS 3-10, TOWNSHIP 40 SOUTH, RANGE 20 EAST SARASOTA COUNTY, FLORIDA



1. This Sketch does not represent a boundary survey. The purpose of this Sketch is to graphically depict the description shown on

Sheets 2-3 of 26.

- 2. Bearings shown hereon are based an assumed meridian. East line of Section 29, Township 39 South, Range 20 East = N.02°49'06"W.
- 3. Description shown hereon has been prepared for this Sketch.

#### LINE TABLE

	EIITE IMPEL	-
LINE	BEARING	DISTANCE
L22	S13°42'55"E	14.74
L23	S00°30'25"W	85.70'
L24	N82°34'07"W	85.62'
L25	N00°30'25"E	77.61'
L26	N08°03'02"E	7.88'
L61	S89°38'31"E	338.33'
L62	S89°38'39"E	486.38'
L63	S86°12'38"E	100.18'
L64	S78°20'03"E	50.99'
L65	S89°38'39"E	50.00'
L66	N67°28'05"E	40.95

#### CURVE TABLE

CURVE	RADIUS	DELTA ANGLE	CHORD BEARING	CHORD LENGTH	ARC LENGTH
C15	30.00'	86'10'01"	N42*34'35"W	40.98'	45.12'
C39	5603.58	04°47'09"	S79°50'37"E	467.92'	468.061
C40	5507.63	04"52'08"	S87°13'50"E	467.89'	468.03'
C41	5603.58	12*11'00"	S83°32'33"E	1189.30'	1191.55

THIS SKETCH DOES NOT REPRESENT A BOUNDARY SURVEY

SEE SHEETS 2 THROUGH 26 FOR SKETCH & DESCRIPTION

PREPARED FOR: THOMAS RANCH LAND PARTNERS

## BRITT SURVEYING, INC.

LAND SURVEYORS AND MAPPERS CERTIFICATE OF AUTHORIZATION NO. L.B. 6638

606 Cypress Avenue Venice Florida 34285 Telephone: (941) 493-1396 Fax: (941) 484-5766 Email: bsi@brittsurveying.com

MARCH 15, 2016 DATE: 16-03-16 JOB NUMBER:

IN SECTIONS 32-34, TOWNSHIP 39 SOUTH, RANGE 20 EAST AND SECTIONS 3-10, TOWNSHIP 40 SOUTH, RANGE 20 EAST SARASOTA COUNTY, FLORIDA

SHEET <u>8</u> OF <u>26</u>



PARKWA 2286.60

N89°29'35 1840.21

SHEET

SEE

#### LINE TABLE

LINE	BEARING	DISTANCE
L17	N85°39'36"W	25.84'
L18	N04°20'24"E	21.35
L19	S85°55'11"E	40.43
L20	N00°30'25"E	365.01'
L21	N14'00'09"E	51.42'
L28	S89°29'35"E	20.00'

#### CURVE TABLE

			· · · · · - · · · ·			
1	ARC LENGTH	CHORD LENGTH	CHORD BEARING	DELTA ANGLE	RADIUS	CURVE
	91.12'	82.61'	N07°30'54"E	87°00'47"	60.00'	C1
	18.95	18.94'	N53°36'23"E	5°10'11"	210.00'	C2
	65.50'	65.24'	N68°56'19"E	17°52'18"	210.00	C3
	160.74	158.94	N63*01'14"E	29'42'29"	310.00'	C4
	139.38'	138.64	N80°18'44"E	20°28'37"	390.00'	C5
	20.60'	20.49'	N80°17'24"E	20°25'58"	57.76'	C6
ĺ	117.09'	98.05'	N63*18'21"W	116*09'08"	57. <b>76</b> °	C7
	20.15	19.69'	N26°24'58"W	42°22'22"	27.24'	C8
	47.96'	39.19'	S70'37'21"W	123°33'00"	22.24	C9
∞	289,91'	267.43'	S48°23'48"W	79'05'54"	210.00'	C10
7	81.22'	76.74	S54°42'18"W	66*28'53"	70.00'	C11
	181.80'	149.08	S82°44'11"W	122°32'39"	85.00'	C12
L1	443.93'	441.45'	N11°01'03"E	21°01'16"	1210.00'	C13
'	293.08'	291.44	N11°01'59"E	20.59,25,	800.00'	C14
	45.12'	40.98	N42°34'35"W	86°10'01"	30.00'	C15
	218.49'	217.98'	S14°47'00"W	13'29'23"	928.00'	C70
~	285.19'	284.37'	S13*58'38"W	15°06'07"	1082.00'	C71
NE O	MATCH L					



#### NOTES:

- 1. This Sketch does not represent a boundary survey. The purpose of this Sketch is to graphically depict the description shown on Sheets 2-3 of 26.
- 2. Bearings shown hereon are based an assumed meridian. East line of Section 29, Township 39 South, Range 20 East = N.02\*49'06"W.
- 3. Description shown hereon has been prepared for this Sketch.

THIS SKETCH DOES NOT REPRESENT A BOUNDARY SURVEY

SEE SHEETS 2 THROUGH 26 FOR SKETCH & DESCRIPTION

PREPARED FOR: THOMAS RANCH LAND PARTNERS



## BRITT SURVEYING, INC.

LAND SURVEYORS AND MAPPERS CERTIFICATE OF AUTHORIZATION NO. L.B. 6638

606 Cypress Avenue Venice Florida 34285 Telephone: (941) 493-1396 Fax: (941) 484-5766 Email: bsi@brittsurveying.com

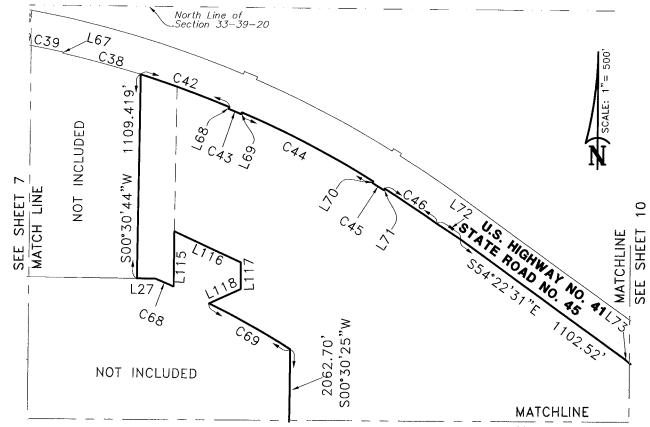
DATE: JOB NUMBER:

16-03-16

MARCH 15, 2016

IN SECTIONS 32-34, TOWNSHIP 39 SOUTH, RANGE 20 EAST AND SECTIONS 3-10, TOWNSHIP 40 SOUTH, RANGE 20 EAST SARASOTA COUNTY, FLORIDA

SHEET \_ 9 OF 26



#### LINE TABLE

SEE SHEET 26

	EINE IMPLE	0.
LINE	BEARING	DISTANCE
L27	N89°29'16"W	100.13
L68	S22°19'13"W	10.00'
L69	N23°06'16"E	10.00'
L70	S31°08'57"W	10.00'
L71	N32°24'25"E	10.00'
L72	S56'35'34"E	155.08'
L73	S51*00'40"E	101.66'
L115	N00*30'25"E	299.99'
L116	S65°21'46"E	400.68'
L117	S00°00'19"E	44.96'
L118	S65*18'18"W	188.09'

#### NOTES:

- 1. This Sketch does not represent a boundary survey. The purpose of this Sketch is to graphically depict the description shown on Sheets 2-3 of 26.
- 2. Bearings shown hereon are based an assumed meridian. East line of Section 29, Township 39 South, Range  $20 \; East = N.02^{\circ}49'06"W.$
- 3. Description shown hereon has been prepared for this Sketch.

CURVE TABLE

CURVE	RADIUS	DELIA ANGLE	CHORD BEARING	CHORD LENGTH	ARC LENGTH
C38	5597.58'	04*30'43"	S75°11'41"E	440.69'	440.80'
C39	5603.58'	04*47'09"	S79*50'37"E	467.92'	468.06
C42	5597.58	05'17'20"	S70°17'39"E	516.53	516.72'
C43	5587.58	00°45'15"	S67°16'21"E	73.55'	73.55
C44	5597.58'	08*17'44"	S62°44'52"E	809.74	810.45
C45	5587.58	00°45'12"	S58*13'22"E	73.47'	73.47'
C46	5597.58'	03*28'13"	S56°06'38"E	338.98'	339.03'
C69	4577.37'	06'20'23"	S60°40'02"E	506.22'	506.48'
C68	4577.37	01*21'10"	S67*12'59"E	108.06'	108.06'

THIS SKETCH DOES NOT REPRESENT A BOUNDARY SURVEY

SEE SHEETS 2 THROUGH 26 FOR SKETCH & DESCRIPTION

PREPARED FOR: THOMAS RANCH LAND PARTNERS

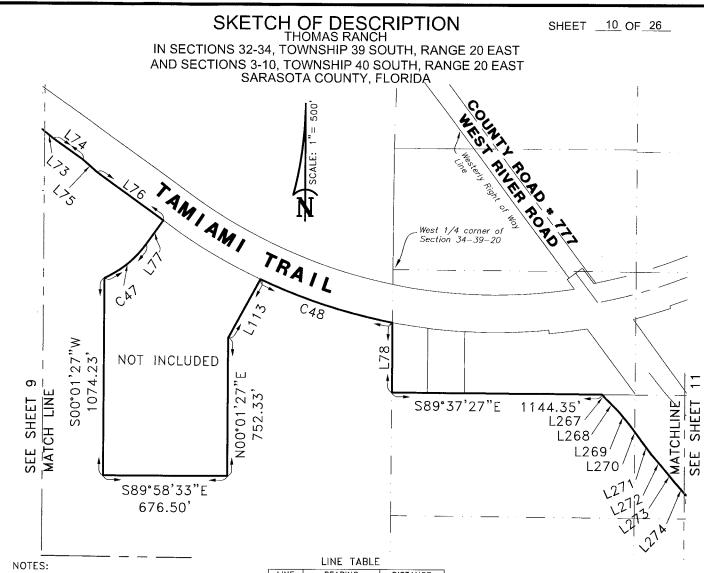
## BRITT SURVEYING, INC.

LAND SURVEYORS AND MAPPERS CERTIFICATE OF AUTHORIZATION NO. L.B. 6638

606 Cypress Avenue Venice Florida 34285 Telephone: (941) 493-1396 Fax: (941) 484-5766 Email: bsi@brittsurveying.com

MARCH 15, 2016 DATE: \_ 16-03-16

JOB NUMBER:



- This Sketch does not represent a boundary survey. The purpose of this Sketch is to graphically depict the description shown on Sheets 2-3 of 26.
- Bearings shown hereon are based an assumed meridian. East line of Section 29, Township 39 South, Range 20 East = N.02\*49'06"W.
- 3. Description shown hereon has been prepared for this Sketch.

LINE	BEARING	DISTANCE
L73	S51*00'40"E	101.66'
L74	S54°20'43"E	199.02'
L75	S48*43'03"E	100.71
L76	S54°22'31"E	447.75'
L77	S35*37'26"W	161.93
L78	S00°16'02"W	379.82'
L113	N28'06'22"E	362.06'
L267	S39*37'34"E	25.91
L268	S45°17'40"E	101.12'
L269	S39°37'34"E	100.12'
L270	\$36°45'49"E	100.00'
L271	S36°45'49"E	100.00'
L272	S41°20'15"E	100.32'
L273	S39*37'34"E	100.12'
L274 S41*56'40"E		100.42'

CURVE TABLE

CURVE	RADIUS	DELTA ANGLE			ARC LENGTH
C47	559.97	29'49'56"	S50'32'24"W	288.28'	291.56'
C48	2999.83'	14"31'46"	S72"07'12"F	758 67'	760.71'

THIS SKETCH DOES NOT REPRESENT A BOUNDARY SURVEY

SEE SHEETS 2 THROUGH 26 FOR SKETCH & DESCRIPTION

PREPARED FOR: THOMAS RANCH LAND PARTNERS

BRITT

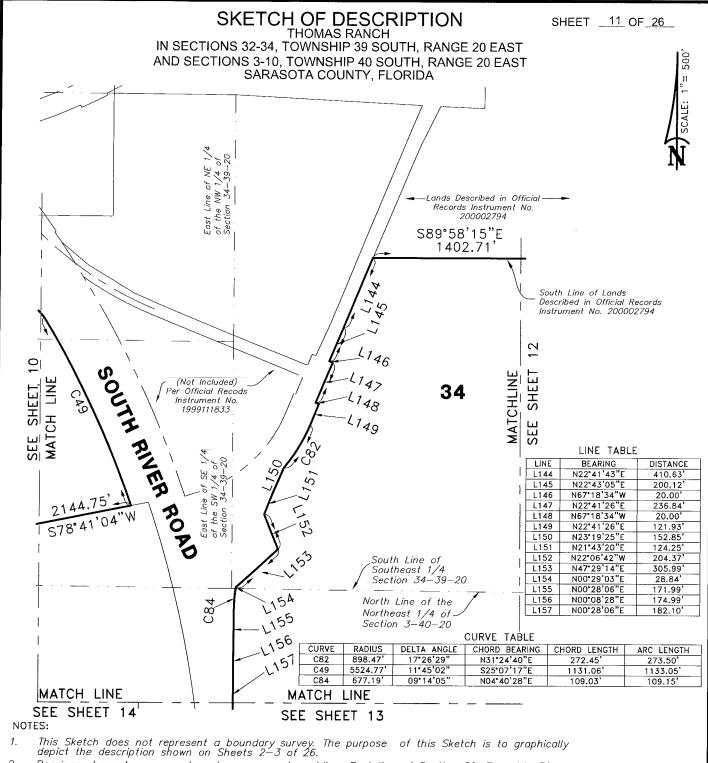
## BRITT SURVEYING, INC.

LAND SURVEYORS AND MAPPERS CERTIFICATE OF AUTHORIZATION NO. L.B. 6638

606 Cypress Avenue Venice Florida 34285 Telephone: (941) 493-1396 Fax: (941) 484-5766 Email: bsi@brittsurveying.com

DATE: MARCH 15, 2016

JOB NUMBER: 16-03-16



 Bearings shown hereon are based an assumed meridian. East line of Section 29, Township 39 South, Range 20 East = N.02\*49'06"W.

3. Description shown hereon has been prepared for this Sketch.

THIS SKETCH DOES NOT REPRESENT A BOUNDARY SURVEY SEE SHEETS 2 THROUGH 26 FOR SKETCH & DESCRIPTION

PREPARED FOR: THOMAS RANCH LAND PARTNERS



### BRITT SURVEYING, INC.

LAND SURVEYORS AND MAPPERS CERTIFICATE OF AUTHORIZATION NO. L.B. 6638

606 Cypress Avenue Venice Florida 34285 Telephone: (941) 493-1396 Fax: (941) 484-5766 Email: bsi@brittsurveying.com

DATE: MARCH 15, 2016

JOB NUMBER: 16-03-16

IN SECTIONS 32-34, TOWNSHIP 39 SOUTH, RANGE 20 EAST AND SECTIONS 3-10, TOWNSHIP 40 SOUTH, RANGE 20 EAST SARASOTA COUNTY, FLORIDA

LINE

L160

L181

#### NOTES:

- 1. This Sketch does not represent a boundary survey. The purpose of this Sketch is to graphically depict the description shown on Sheets 2-3 of 26.
- 2. Bearings shown hereon are based an assumed meridian. East line of Section 29, Township 39 South, Range  $20 \; East = N.02^{\circ}49'06"W.$

L202

3. Description shown hereon has been prepared for this Sketch.

> S89°58'15"E 1402.71

LINE TABLE

BEARING DISTANCE S03°22'55' 186.57 S35°21'44"W 120.07

302.96

L203

L161 L162 N88°25'14"E 95.82 L163 S41\*49'13" 54.00 N16'08'04"E L164 251.64 S07\*22'52"E L165 170.05 L166 N69°59'39"E 89.35 L167 N71°33'44"E 296.55 L168 S74°55'23"E 91.96 L169 S47°44'12"E

L170	S16°07'21"E	153.23
L171	N81°58'51"W	49.44
L172	S04°55'20"W	144.97
L173	S45°01'04"W	71.19
L174	S06'02'12"E	236.71
L175	S57°49'15"E	140.05
L176	N39°40'23"E	57.53
L177	S62'53'44"E	207.47
L178	S72°59'05"W	154.84
L179	S47°48'47"E	186.26
L180	S68*50'27"E	274.47

S81'58'17"E

LINE TABLE

SHEET \_\_12\_OF\_\_26

	LINE	BEARING	DISTANCE
	L182	S56*56'55"E	94.29'
	L183	N84'30'01"E	82.63'
	L184	N14°39'28"E	142.10'
	L185	N30°16'16"E	194.74
	L186	N49°51'05"E	136.17
	L187	N50°39'19"E	179.47'
	L188	S20°31'27"W	91.63'
	L189	S45°03'46"W	362.63'
	L190	S12'14'52"W	171.50
	L191	S44*32'15"E	341.86'
	L192	N14°39'28"E	8.70'
	L193	S08°33'32"E	86.04'
	L194	S83°14'45"E	69.91'
	L195	S05°06'21"W	95.70'
1	L196	S29°03'41"E	33.73'
	L197	S38'02'50"E	118.85'
	L198	S27°47'42"E	66.70'
	L199	S04°48'13"W	30.50'
	L200	S82*01'27"E	62.19'
	L201	S49°16'49"W	35.75'
	L202	S87°08'01"W	50.53

S21°34'05"E

193 SHEET L173 L162 L171 60 North Line of the N85°16'01"W Northeast 1/4 of Section 3-40-20 1689.63 ,49"W 86'W 500.40

THIS SKETCH DOES NOT REPRESENT A BOUNDARY SURVEY

SEE SHEET 13

MATCH LINE

SEE SHEETS 2 THROUGH 26 FOR SKETCH & DESCRIPTION

PREPARED FOR: THOMAS RANCH LAND PARTNERS



### BRITT SURVEYING, INC.

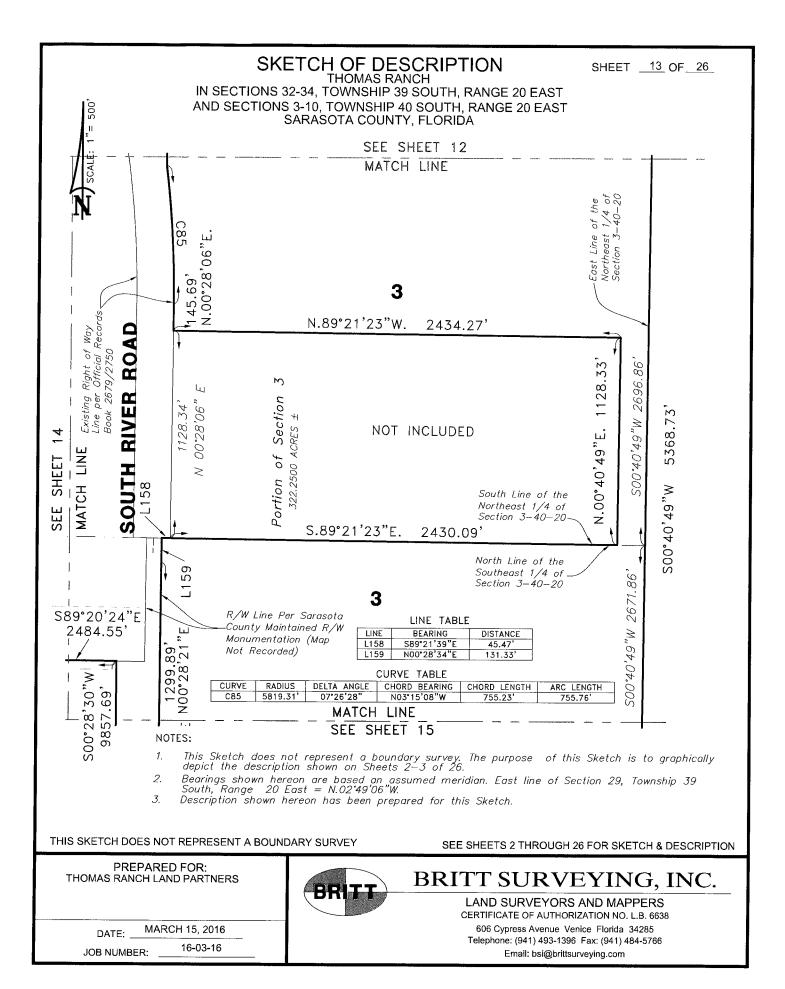
LAND SURVEYORS AND MAPPERS CERTIFICATE OF AUTHORIZATION NO. L.B. 6638

606 Cypress Avenue Venice Florida 34285 Telephone: (941) 493-1396 Fax; (941) 484-5766 Email: bsi@brittsurveying.com

MARCH 15, 2016 DATE:

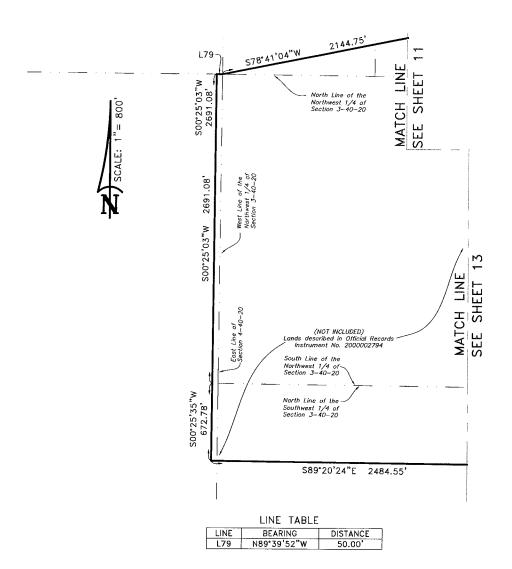
JOB NUMBER:

16-03-16



SHEET \_\_14\_ OF \_\_26\_\_

THOMAS RANCH
IN SECTIONS 32-34, TOWNSHIP 39 SOUTH, RANGE 20 EAST
AND SECTIONS 3-10, TOWNSHIP 40 SOUTH, RANGE 20 EAST
SARASOTA COUNTY, FLORIDA



#### NOTES:

- This Sketch does not represent a boundary survey. The purpose of this Sketch is to graphically depict the description shown on Sheets 2-3 of 26.
- Bearings shown hereon are based an assumed meridian. East line of Section 29, Township 39 South, Range 20 East = N.02\*49'06"W.

3. Description shown hereon has been prepared for this Sketch.

THIS SKETCH DOES NOT REPRESENT A BOUNDARY SURVEY

SEE SHEETS 2 THROUGH 26 FOR SKETCH & DESCRIPTION

PREPARED FOR: THOMAS RANCH LAND PARTNERS



## BRITT SURVEYING, INC.

LAND SURVEYORS AND MAPPERS CERTIFICATE OF AUTHORIZATION NO. L.B. 6638

606 Cypress Avenue Venice Florida 34285 Telephone: (941) 493-1396 Fax: (941) 484-5766 Email: bsi@brittsurveying.com

DATE: MARCH 15, 2016

JOB NUMBER:

16-03-16

#### SKETCH OF DESCRIPTION THOMAS RANCH SHEET \_\_15\_OF\_\_26\_ IN SECTIONS 32-34, TOWNSHIP 39 SOUTH, RANGE 20 EAST AND SECTIONS 3-10, TOWNSHIP 40 SOUTH, RANGE 20 EAST SARASOTA COUNTY, FLORIDA SEE SHEET 13 N00°28'21"E MATCH LINE 86 East Line of the Southeast 1/4 ( Section 3-40-2 ROAD 9857.69 S00.40'49"W 5368.73 RIVER S00°28'30"W S00°40'49"W 35"| OUTH N00°28 Existing Right of Way per South Line of the Deed Book 168, Page 240 Southeast 1/4 of Section 3-40-20-Š N89°17'37"W 3 2615.97 RIVER ROAD S89°17'37"E 2615.80 10 300.23 2671 S89°31'36"E Northeast Quarter Section 10-40-20 235.01 S00°40'09"W 461.57 ,24"E 206 10 N00°28' 7 21 TOM INCLUDED MATCH LINE SEE SHEET 16 LINE TABLE BEARING N00"28'35" LINE DISTANCE L204 12.22 306.48 L206 N76°35'59"E S37°45'05" L207 315.52 L208 S00°00'00"E 53.94 NOTES: L212 573.66

- This Sketch does not represent a boundary survey. The purpose of this Sketch is to graphically depict the description shown on Sheets 2-3 of 26.
- Bearings shown hereon are based an assumed meridian. East line of Section 29, Township 39 South, Range 20 East = N.02'49'06"W.
- 3. Description shown hereon has been prepared for this Sketch.

THIS SKETCH DOES NOT REPRESENT A BOUNDARY SURVEY

SEE SHEETS 2 THROUGH 26 FOR SKETCH & DESCRIPTION

PREPARED FOR: THOMAS RANCH LAND PARTNERS



### BRITT SURVEYING, INC.

LAND SURVEYORS AND MAPPERS CERTIFICATE OF AUTHORIZATION NO. L.B. 6638

606 Cypress Avenue Venice Florida 34285
Telephone: (941) 493-1396 Fax: (941) 484-5766
Email: bsi@brittsurveying.com

DATE: MARCH 15, 2016

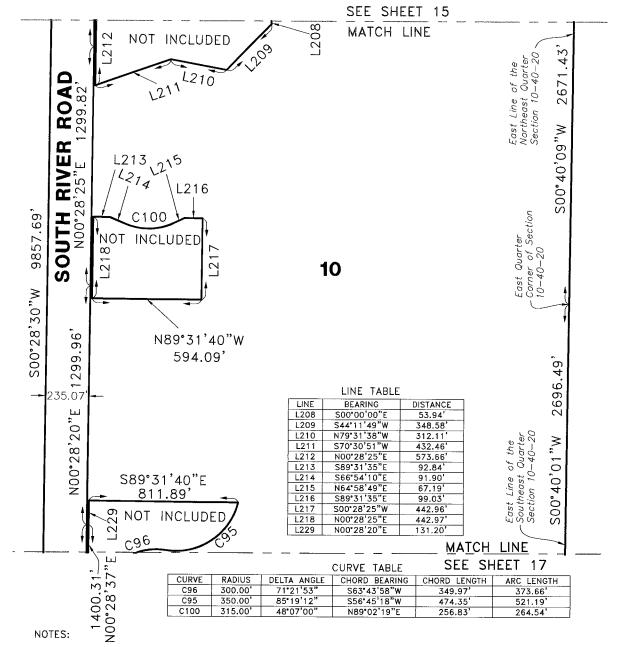
JOB NUMBER: 16-03-16

SHEET 16 OF 26

500

THOMAS RANCH

IN SECTIONS 32-34, TOWNSHIP 39 SOUTH, RANGE 20 EAST AND SECTIONS 3-10, TOWNSHIP 40 SOUTH, RANGE 20 EAST SARASOTA COUNTY, FLORIDA



- This Sketch does not represent a boundary survey. The purpose of this Sketch is to graphically depict the description shown on Sheets 2-3 of 26.
- Bearings shown hereon are based an assumed meridian. East line of Section 29, Township 39 South, Range 20 East = N.02'49'06"W.
- . Description shown hereon has been prepared for this Sketch.

THIS SKETCH DOES NOT REPRESENT A BOUNDARY SURVEY

SEE SHEETS 2 THROUGH 26 FOR SKETCH & DESCRIPTION

PREPARED FOR: THOMAS RANCH LAND PARTNERS



## BRITT SURVEYING, INC.

LAND SURVEYORS AND MAPPERS CERTIFICATE OF AUTHORIZATION NO. L.B. 6638

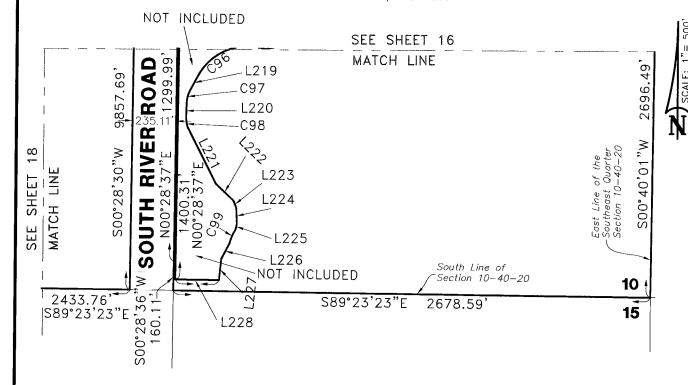
606 Cypress Avenue Venice Florida 34285 Telephone: (941) 493-1396 Fax: (941) 484-5766 Email: bsl@brittsurveying.com

DATE: MARCH 15, 2016

JOB NUMBER: 16-03-16

IN SECTIONS 32-34, TOWNSHIP 39 SOUTH, RANGE 20 EAST AND SECTIONS 3-10, TOWNSHIP 40 SOUTH, RANGE 20 EAST SARASOTA COUNTY, FLORIDA

SHEET \_\_17 OF 26



#### LINE TABLE

	LINE IADEL	
LINE	BEARING	DISTANCE
L208	S00'00'00"E	53.94'
L209	S44°11'49"W	348.58'
L210	N79°31'38"W	312.11
L211	S70*30'51"W	432.46'
L212	N00°28'25"E	573.66'
L213	S89°31'35"E	92.84'
L214	S66°54'10"E	91.90'
L215	N64°58'49"E	67.19'
L216	S89°31'35"E	99.03'
L217	S00°28'25"W	442.96'
L218	N00°28'25"E	442.97'
L229	N00°28'20"E	131.20'

#### CURVE TABLE

CURVE	RADIUS	DELTA ANGLE	CHORD BEARING	CHORD LENGTH	ARC LENGTH
C96	300.00'	71*21'53"	S63°43'58"W	349.97'	373.66'
C95	350.00'	85'19'12"	S56°45'18"W	474.35'	521.19'
C100	315.00'	48*07'00"	N89°02'19"E	256.83'	264.54'

#### NOTES:

- This Sketch does not represent a boundary survey. The purpose of this Sketch is to graphically depict the description shown on Sheets 2-3 of 26.
- Bearings shown hereon are based an assumed meridian. East line of Section 29, Township 39 South, Range 20 East = N.02'49'06"W. 2.
- Description shown hereon has been prepared for this Sketch.

THIS SKETCH DOES NOT REPRESENT A BOUNDARY SURVEY

SEE SHEETS 2 THROUGH 26 FOR SKETCH & DESCRIPTION

PREPARED FOR: THOMAS RANCH LAND PARTNERS



### BRITT SURVEYING, INC.

LAND SURVEYORS AND MAPPERS CERTIFICATE OF AUTHORIZATION NO. L.B. 6638

606 Cypress Avenue Venice Florida 34285 Telephone: (941) 493-1396 Fax: (941) 484-5766 Email: bsi@brittsurveying.com

MARCH 15, 2016 DATE: 16-03-16 JOB NUMBER:

## SKETCH OF DESCRIPTION THOMAS RANCH SHEET \_\_18\_OF\_\_26\_ IN SECTIONS 32-34, TOWNSHIP 39 SOUTH, RANGE 20 EAST AND SECTIONS 3-10, TOWNSHIP 40 SOUTH, RANGE 20 EAST SARASOTA COUNTY, FLORIDA 9 MATCH LINE SHEET MATCH LINE SEE

South line of the

Section 09-40-20

S89°21'03"E

Southeast Quarter of

2642.80

9 10

16 15

### NOTES:

- This Sketch does not represent a boundary survey. The purpose of this Sketch is to graphically depict the description shown on Sheets 2-3 of 26.
- Bearings shown hereon are based an assumed meridian. East line of Section 29, Township 39 South, Range 20 East =  $N.02^{\circ}49'06''W$ . Description shown hereon has been prepared for this Sketch. 2.

THIS SKETCH DOES NOT REPRESENT A BOUNDARY SURVEY

SEE SHEETS 2 THROUGH 26 FOR SKETCH & DESCRIPTION

SEE

South Line of

S89°23'23"E

Section 10-40-20

2433.76

PREPARED FOR: THOMAS RANCH LAND PARTNERS

South Quarter Corner

of Section 09-40-20

2642.30

S89°20'16"E



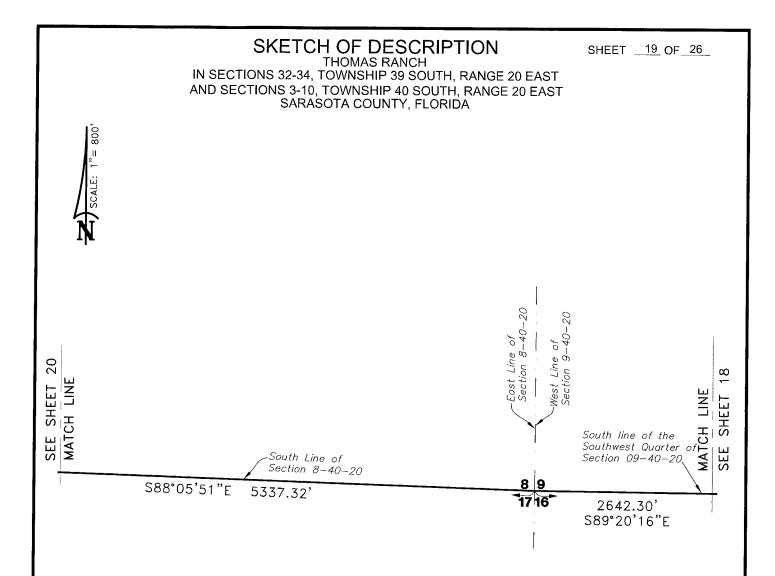
### BRITT SURVEYING, INC.

LAND SURVEYORS AND MAPPERS CERTIFICATE OF AUTHORIZATION NO. L.B. 6638

606 Cypress Avenue Venice Florida 34285 Telephone: (941) 493-1396 Fax: (941) 484-5766 Email: bsi@brittsurveying.com

MARCH 15, 2016 DATE:

JOB NUMBER:



### NOTES:

- This Sketch does not represent a boundary survey. The purpose of this Sketch is to graphically depict the description shown on Sheets 2-3 of 26.
- Bearings shown hereon are based an assumed meridian. East line of Section 29, Township 39 South, Range 20 East = N.02'49'06"W.
  Description shown hereon has been prepared for this Sketch.

THIS SKETCH DOES NOT REPRESENT A BOUNDARY SURVEY

SEE SHEETS 2 THROUGH 26 FOR SKETCH & DESCRIPTION

PREPARED FOR: THOMAS RANCH LAND PARTNERS



### BRITT SURVEYING, INC.

LAND SURVEYORS AND MAPPERS CERTIFICATE OF AUTHORIZATION NO. L.B. 6638

606 Cypress Avenue Venice Florida 34285 Telephone: (941) 493-1396 Fax: (941) 484-5766 Email: bsi@brittsurveying.com

MARCH 15, 2016 DATE: 16-03-16 JOB NUMBER:

# SKETCH OF DESCRIPTION THOMAS RANCH IN SECTIONS 32-34, TOWNSHIP 39 SOUTH, RANGE 20 EAST AND SECTIONS 3-10, TOWNSHIP 49 SOUTH, RANGE 20 EAST SARASOTA COUNTY, FLORIDA SHEET 20 OF 26 THOMAS RANCH IN SECTIONS 32-34, TOWNSHIP 39 SOUTH, RANGE 20 EAST SARASOTA COUNTY, FLORIDA SHEET 20 OF 26 TOWNSHIP 39 SOUTH, RANGE 20 EAST SARASOTA COUNTY, FLORIDA SHEET 20 OF 26 SOUTH Line of Section 3-40-20 South Line of Section 8-40-20 N89\*38'44"W 5348.15' N89\*38'44"W 5348.15' SHEET 20 OF 26 SOUTH Line of Section 8-40-20 The section 8-40-20 South Line of Section 8-40-20 N89\*38'44"W 5348.15' N89\*38'44"W 5348.15'

### NOTES:

- This Sketch does not represent a boundary survey. The purpose of this Sketch is to graphically depict the description shown on Sheets 2-3 of 26.
- Bearings shown hereon are based an assumed meridian. East line of Section 29, Township 39 South, Range 20 East = N.02 49 06 W.

3. Description shown hereon has been prepared for this Sketch.

THIS SKETCH DOES NOT REPRESENT A BOUNDARY SURVEY

SEE SHEETS 2 THROUGH 26 FOR SKETCH & DESCRIPTION

S88°05'51"F

PREPARED FOR: THOMAS RANCH LAND PARTNERS



### BRITT SURVEYING, INC.

LAND SURVEYORS AND MAPPERS CERTIFICATE OF AUTHORIZATION NO. L.B. 6638

606 Cypress Avenue Venice Florida 34285 Telephone: (941) 493-1396 Fax: (941) 484-5766 Email: bsi@brittsurveying.com

DATE: MARCH 15, 2016

JOB NUMBER:

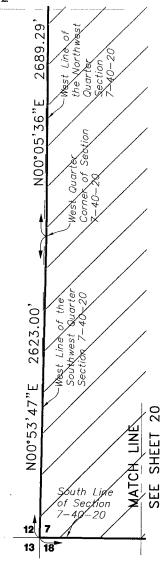
SHEET 21 OF 26

THOMAS RANCH IN SECTIONS 32-34, TOWNSHIP 39 SOUTH, RANGE 20 EAST AND SECTIONS 3-10, TOWNSHIP 40 SOUTH, RANGE 20 EAST SARASOTA COUNTY, FLORIDA

**N** SCALE: 1"= 500

SEE SHEET 22

MATCH LINE



### NOTES:

- 1. This Sketch does not represent a boundary survey. The purpose of this Sketch is to graphically depict the description shown on Sheets 2-3 of 26.
- Bearings shown hereon are based an assumed meridian. East line of Section 29, Township 39 South, Range 20 East = N.02'49'06"W.
- 3. Description shown hereon has been prepared for this Sketch.

THIS SKETCH DOES NOT REPRESENT A BOUNDARY SURVEY

SEE SHEETS 2 THROUGH 26 FOR SKETCH & DESCRIPTION

PREPARED FOR: THOMAS RANCH LAND PARTNERS



### BRITT SURVEYING, INC.

LAND SURVEYORS AND MAPPERS CERTIFICATE OF AUTHORIZATION NO. L.B. 6638

606 Cypress Avenue Venice Florida 34285 Telephone: (941) 493-1396 Fax: (941) 484-5766 Email: bsl@brittsurveying.com

DATE: MARCH 15, 2016

JOB NUMBER:

SHEET \_\_22\_OF\_\_26\_

this Sketch is to graphically

of

The purpose

Township

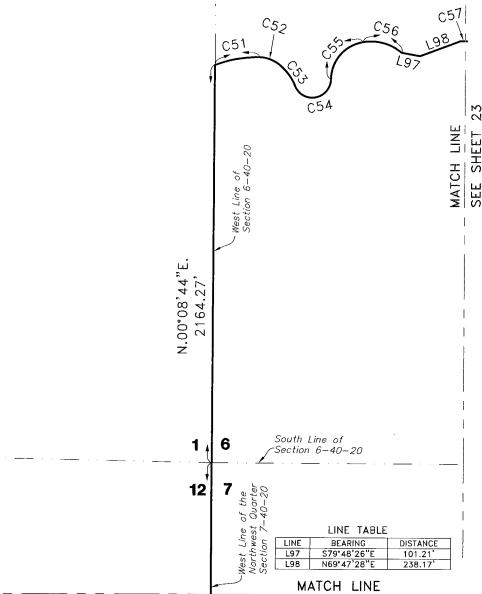
29,

of Section

Bearings shown hereon are based an assumed meridian. East line South, Range 20 East = N.02.49'06"W. Description shown hereon has been prepared for this Sketch.

THOMAS RANCH IN SECTIONS 32-34, TOWNSHIP 39 SOUTH, RANGE 20 EAST AND SECTIONS 3-10, TOWNSHIP 40 SOUTH, RANGE 20 EAST SARASOTA COUNTY, FLORIDA





This Sketch does not represent a boundary survey, depict the description shown on Sheets 2-3 of 26.

 $\sim$ i ₩.

SEE SHEET 21

			CURVE TABLE	SEE SHEET 21		
CURVE	RADIUS	DELTA ANGLE	CHORD BEARING	CHORD LENGTH	ARC LENGTH	
C51	633.03'	22°39'05"	N80°07'08"E	248.64'	250.26	
C52	174.77	35°33'31"	S70°46'34"E	106.73	108.46	
C53	280.04'	31'09'43"	S37*24'57"E	150.44'	152.31	
C54	103.32	157'38'36"	N79*20'37"E	202.71'	284.27	
C55	206.41	79"37'44"	N40°20'11"E	264.33'	286.86	
C56	255.42'	50°26'37"	S74°37'38"E	217.68'	224.88	
C57	565.61	33°10'24"	N76°20'49"E	322.92'	327.48	

THIS SKETCH DOES NOT REPRESENT A BOUNDARY SURVEY

SEE SHEETS 2 THROUGH 26 FOR SKETCH & DESCRIPTION

PREPARED FOR: THOMAS RANCH LAND PARTNERS



### BRITT SURVEYING, INC.

LAND SURVEYORS AND MAPPERS CERTIFICATE OF AUTHORIZATION NO. L.B. 6638

606 Cypress Avenue Venice Florida 34285 Telephone: (941) 493-1396 Fax: (941) 484-5766 Email: bsi@brittsurveying.com

DATE:

MARCH 15, 2016

JOB NUMBER:

SHEET <u>23</u> OF 26

of this Sketch is to graphically

Township

29,

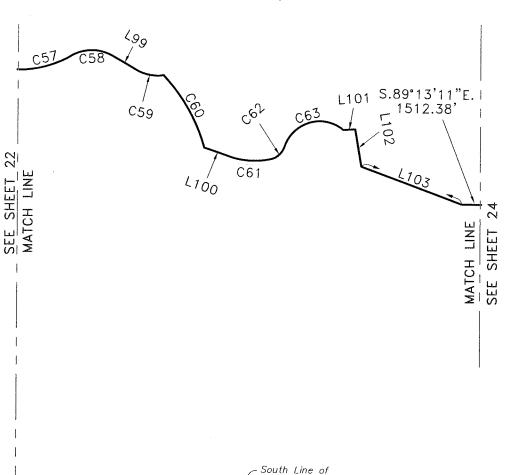
Section

are based an assumed meridian. East line of = N.02\*49'06"W. represent a boundary survey. The purpose shown on Sheets 2-3 of 26.

Bearings shown hereon are based an assumed meriaian. Łas South, Range 20 East = N.0249'06"W. Description shown hereon has been prepared for this Sketch.

THOMAS RANCH
IN SECTIONS 32-34, TOWNSHIP 39 SOUTH, RANGE 20 EAST AND SECTIONS 3-10, TOWNSHIP 40 SOUTH, RANGE 20 EAST SARASOTA COUNTY, FLORIDA





Section 6-40-20

### LINE TABLE

LINE	BEARING	DISTANCE
L100	S71*12'24"E	151.95
L101	N86°22'25"E	63.92'
L102	S09°41'57"E	205.89
L103	S69°24'57"E	583.03

### CURVE TABLE

CURVE	RADIUS	DELTA ANGLE	CHORD BEARING	CHORD LENGTH	ARC LENGTH
C57	565.61	33'10'24"	N76°20'49"E	322.92'	327.48'
C58	224.35'	59*25'43"	N89°28'28"E	222.41'	232.70'
C59	238.12	37°10'44"	S79*24'02"E	151.82'	154.52'
C60	912.50	28'31'33"	S29'07'59"E	449.63'	454.31
C61	407.21	31*34'41"	S86°59'44"E	221.60'	224.43'
C62	100.00'	59*16'15"	N47°34'48"E	98.90'	103.45
C63	202.10'	111*57'19"	N73*55'20"E	335.00'	394.89'

THIS SKETCH DOES NOT REPRESENT A BOUNDARY SURVEY

SEE SHEETS 2 THROUGH 26 FOR SKETCH & DESCRIPTION

PREPARED FOR: THOMAS RANCH LAND PARTNERS



### BRITT SURVEYING, INC.

LAND SURVEYORS AND MAPPERS CERTIFICATE OF AUTHORIZATION NO. L.B. 6638

606 Cypress Avenue Venice Florida 34285 Telephone: (941) 493-1396 Fax: (941) 484-5766 Email: bsi@brittsurveying.com

DATE: JOB NUMBER:

16-03-16

MARCH 15, 2016

SHEET 24 OF 26

of this Sketch is to graphically

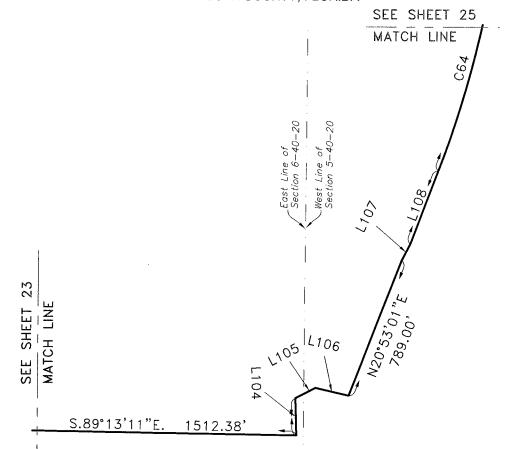
Township

Section 29,

Bearings shown hereon are based an assumed meridian. East line of South, Range 20 East =  $N.02^{\circ}49^{\circ}06^{\circ}W$ . Description shown hereon has been prepared for this Sketch.

Sketch does not represent a boundary survey. The purpose it the description shown on Sheets 2-3 of 26.

THOMAS RANCH IN SECTIONS 32-34, TOWNSHIP 39 SOUTH, RANGE 20 EAST AND SECTIONS 3-10, TOWNSHIP 40 SOUTH, RANGE 20 EAST SARASOTA COUNTY, FLORIDA



NOTES:

LINE TABLE

	EINE IMPLE	
LINE	BEARING	DISTANCE
L104	N01°26'06"W	202.49'
L105	N62°12'10"E	121.17'
L106	S77°06'59"E	186.82'
L107	N26°35'39"E	100.50'
L108	N20°53'01"E	425.81'

CURVE TABLE

CURVE	RADIUS	DELTA ANGLE	CHORD BEARING	CHORD LENGTH	ARC LENGTH
C64	5579.58'	11*44'31"	N15"00'45"E	1141.45'	1143.45'

THIS SKETCH DOES NOT REPRESENT A BOUNDARY SURVEY

SEE SHEETS 2 THROUGH 26 FOR SKETCH & DESCRIPTION

PREPARED FOR: THOMAS RANCH LAND PARTNERS



### BRITT SURVEYING, INC.

LAND SURVEYORS AND MAPPERS CERTIFICATE OF AUTHORIZATION NO. L.B. 6638

606 Cypress Avenue Venice Florida 34285 Telephone: (941) 493-1396 Fax: (941) 484-5766 Email: bsi@brittsurveying.com

DATE: MARCH 15, 2016

JOB NUMBER:

SHEET 25 OF 26

THOMAS RANCH
IN SECTIONS 32-34, TOWNSHIP 39 SOUTH, RANGE 20 EAST
AND SECTIONS 3-10, TOWNSHIP 40 SOUTH, RANGE 20 EAST
SARASOTA COUNTY, FLORIDA

**J** SCALE: 1"= 500'

### NOTES:

- This Sketch does not represent a boundary survey. The purpose of this Sketch is to graphically depict the description shown on Sheets 2-3 of 26.
- Bearings shown hereon are based an assumed meridian. East line of Section 29, Township 39 South, Range 20 East = N.02\*49'06"W.
- 3. Description shown hereon has been prepared for this Sketch.

SEE SHEET MATCH LINE

South Line of Section 32—39—20

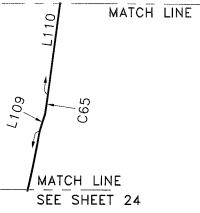
\$88°00'00"E 1039.21' \$89°29'35"E 830.42' MATCH LINE SEE SHEET

### WEST VILLAGES PARKWAY

N88°00'00"W 1040.85'

N89°29'35"W 832.12'

SEE SHEET 6



LINE TABLE

LINE	BEARING	DISTANCE
L109	N17*23'11"E	98.66'
L110	N07°05'12"E	704.37'

CURVE TABLE

CURV		DELTA ANGLE	CHORD BEARING	CHORD LENGTH	ARC LENGTH
C65	5594.58	01°03'18"	N07°36'51"E	103.01	103.01'

THIS SKETCH DOES NOT REPRESENT A BOUNDARY SURVEY

SEE SHEETS 2 THROUGH 26 FOR SKETCH & DESCRIPTION

PREPARED FOR: THOMAS RANCH LAND PARTNERS

BRITT

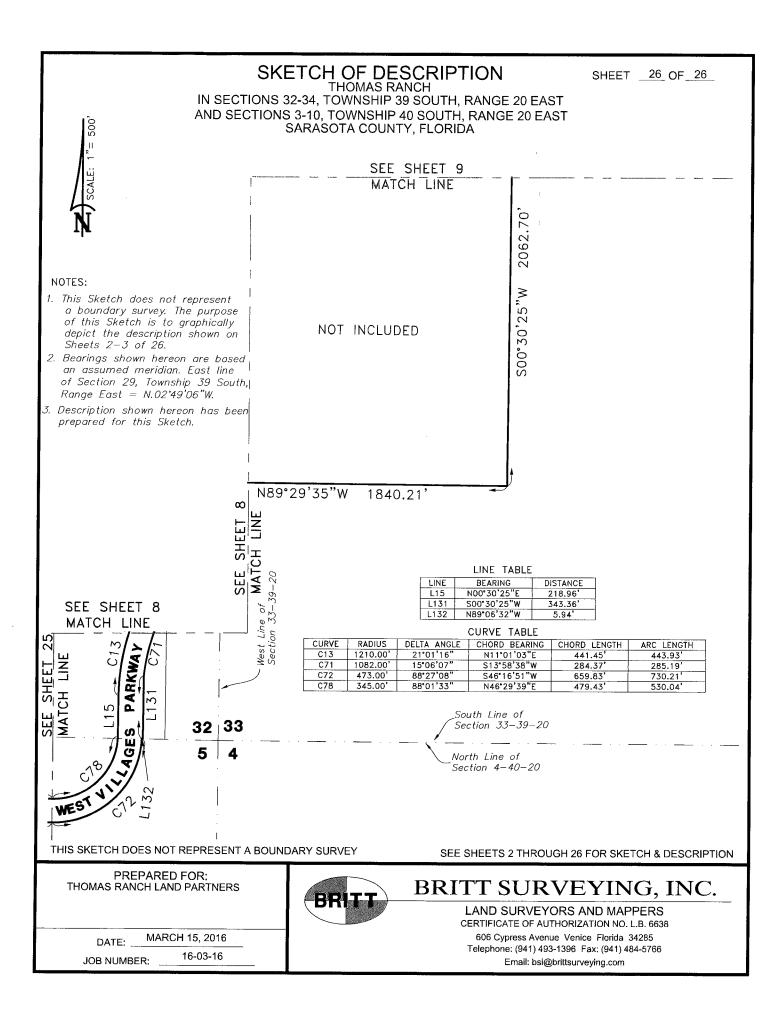
### BRITT SURVEYING, INC.

LAND SURVEYORS AND MAPPERS CERTIFICATE OF AUTHORIZATION NO. L.B. 6638

606 Cypress Avenue Venice Florida 34285 Telephone: (941) 493-1396 Fax: (941) 484-5766 Email: bsi@brittsurveying.com

DATE: MARCH 15, 2016

JOB NUMBER: 16-03-16



### **EXHIBIT "B"**

# CONCEPT PLAN DEPICTING THE PROJECT TO BE DEVELOPED ON THE PROPERTY

# WEST VILLAGES INDEX MAP

EXISTING ROADWAY







APPROXIMATE TOWN CENTER LOCATION (2)







4 LANE W/ NEV & 8' SIDEWALKS







































SIGNAL SIGNAL APPROXIMATE VIELAGE CENTER LOCATION (3)













APPROXIMATE FUTURE SIGNAL LOCATION







(D)

(10) CONFERNANT USES. ACTIVITES AND FACULTES AND OTHER PUBLIC USES.
ACTIVITES AND FACULTES INCLIDING CONFERNMENT ADMINISTRAINES.
SCHOOLS URBARIES THE MACLINISTRAIN ONE THE STATIONS.
SCHOOLS URBARIES THE SERVENCH ONLY OF STATIONS. THE STATIONS.
AND BUILDINGS STATIONS. THE SAN EXCENTION OF STATIONS. AND STATIONS. AND STATIONS. THE SAN EXCENTION OF STATIONS. THE STATION OF SERVENCH AND THE STATIONS. THE STATION OF SERVENCH AND SERVENCH AND THE STATIONS OF SERVENCH AND THE STATIONS. THE STATION OF SERVENCH AND SERVENCH AND SERVENCH AND SERVENCH ROOM IN FIRED LAND.
DEVELOPMENT CODE. SEAS. CITY OF NORTH FOR TUNINED LAND.

ADOPTED ###

ORDINANCE NO. # PETITION NO. #



Index Map

West Villages

1) ACREAGES ARE APPROXIMATE. BINAL ACREAGE LOCATIONS SUBJECT TO REPREMENTED BASED UPON EXISTING SITE CONDITIONS AND FINAL VILLAGE DISTRICT PATTERN PLANS.

(2) ARRADED WITHIN THIS DESIGNATION WILL INCLUDE 300-1 DOD ACRES TO TOWN CENTER WAY COMPAND, WILLAGE THE PUBSITY IN MEDITY (EVELS FOR TOWN CENTER AND DESIGNED ACCORDING TO HE WILLAGE DESIGNATION MEDITIONS). HALL ICCARIONS WILL BE DETERMINED DURING THE VID-FP, PROCESS.

(3) AREAS DERNED WITHIN THIS DESIGNATION WILL INCLUDE VILLAGE CENTER AT THE DEVINEY TATIONS THE VERSE FOR VILLAGE CENTER AND DESIGNED ACCORDING TO THE VILLAGE DESIGNA PRINCIPIES (53-209LIDG). FINAL LOCATIONS WILL BE DETERMINED DURING THE V.D.P.P. PROCESS.

(4) LOCATION AND CONFIGURATION OF PARKS SHALL BE DETERMINED BY AGREEMENT BETWEEN THE PROFERTY OWNER AND THE CITY OF NORTH PORT.

[5] 12' MULTI-MODAL TRAUS MAY BE SAUSTED BY AN 8' SDEWALK AND 4' BIKE LANES. AND SHALL BE FURTHER REINED WITH FUTURE VILLAGE DISTRICT PATTERN PLANS.

(4) 8' - 12' TRAILS WILL BE DELINEATED ON V.D.P.P., AND MAY BE COMBINED WITH INTERNAL ROADWAYS.

ONIA ENERALIZADA

(7) THE WEST VILLAGES IMPROVEMENT DISTRICT WILL COORDINATE WITH THE APPLICABLE GOVERNING AUTHORITY TO ESTABLISH ACCESS MANAGEMENT GRIFFIA.

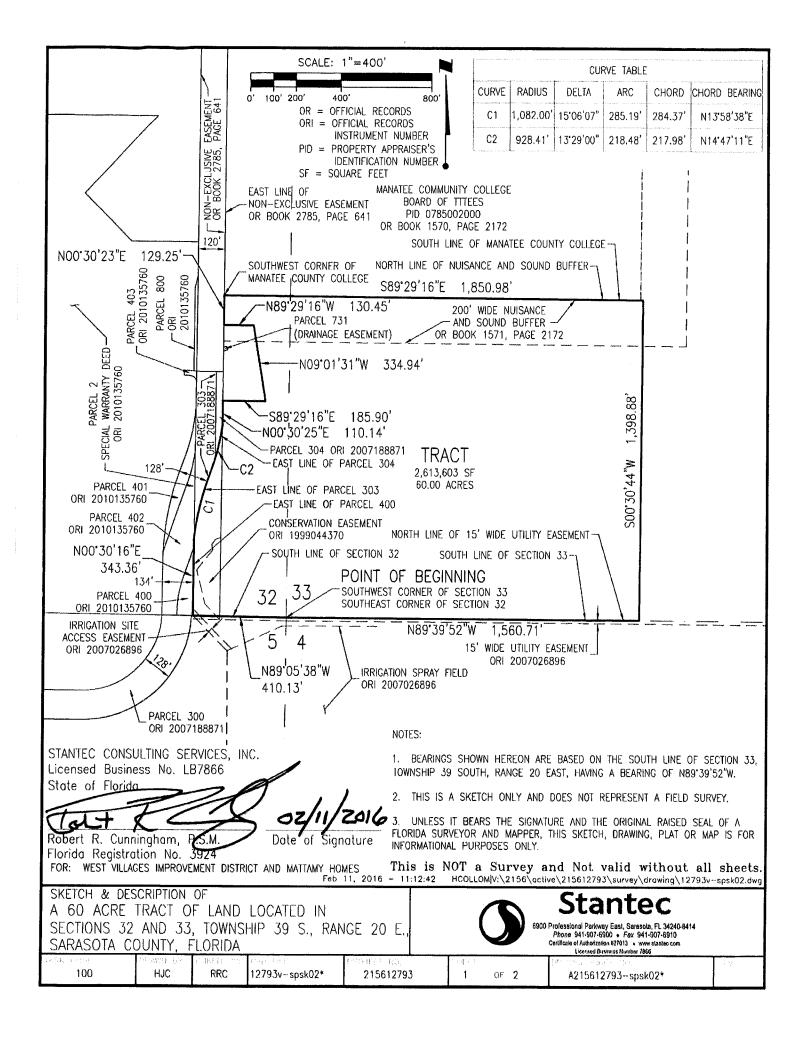
(8) FINAL LOCATIONS OF VILLAGE CENTERS, PUBLIC FACILITY SITES, SCHOOL SITES, VILLAGE BOUNDARES AND ROADWAY CORRIDORS SHALL BE DETERMINED DURNG THE V.D.P.P. PROCESS.

(?) FINAL ALIGMMENT OF CORRIDORS / ROADWAYS IS SUBJECT TO FINAL APPROVAL OF JURISDICTIONAL AGENCIES.

FINAL SIZE, LOCATION, AND CONFIGURATION OF UTUTIES/PUBLIC FACULTIES SHALL BE DEFERMINED BY AGREEMENI BETWEEN THE PROPERTY OWNER AND THE CITY OF NORTH FORT.

### EXHIBIT "C"

### **DONATED LAND**



DESCRIPTION (Prepared by the Signing Surveyor & Mapper)

A tract lying in Sections 32 and 33, Township 39 South, Range 20 East, Sarasota County, Florida, being more particularly described as follows:

BEGIN at the southwest corner of said Section 33 and the southeast corner of said Section 32; thence N.89°05'38"W., along the south line of said section 32, a distance of 410.13 feet to the southeast corner of Parcel 400 as recorded in Official Records Instrument Number 2010135760 in said Public Records; thence N.00°30'16"E., along the east line of said Parcel 400, a distance of 343.36 feet to the southerly most corner of Parcel 303 os recorded in Official Records Instrument Number 2007188871 in said Public Records, being the point of curvature of a non-tangent curve to the right, having a radius of 1,082.00 feet and a central angle of 15°06'07"; thence northerly along the arc of said curve, along the east line of said Parcel 303, a distance of 285.19 feet, said curve having a chord bearing and distance of N.13°58'38"E., 284.37 feet, to the point of reverse curvature of a curve to the left having a radius of 928.41 feet and a central angle of 13°29'00"; thence northerly along the arc of said curve, also partially along said east line of Parcel 303 and partially along the east line of Parcel 304 as recorded in Official Records Instrument Number 2007188871 in said Public Records, a distance of 218.48 feet to the point of tangency of said curve; thence N.00°30'25"E., along said east line of Parcel 304, a distance of 110.14 feet; thence S.89°29'16"E., a distance of 185.90 feet; thence N.09°01'31"W., a distance of 334.94 feet; thence N.89°29'16"W., a distance of 130.45 feet to a point on the east line of a Non-Exclusive Easement as recorded in Official Records Book 2785, Page 641 in said Public Records; thence N.00°30'23"E., along said east line of a Non-Exclusive Easement, a distance of 129.25 feet to the southwest corner of Manatee Community College as recorded in Official Records Book 1570, Page 2172 in said Public Records; thence S.89°29'16"E., along the south line of said Manatee Community College and the easterly extension thereof, a distance of 1,850.98 feet; thence S.00°30'44"W., a distance of 1,398.88 feet to a point on the south line of above—mentioned Section 33; thence N.89°39'52"W., along the south line of said Section 33, a distance of 1,560.71 feet to the POINT OF BEGINNING.

Said tract contains 2,613,603 square feet or 60.00 acres, more or less.

			ICT AND MATTAMY H	OMES This i	s NOT a 12 HCOLLO	Surve M V:\2156	y and Not valid without a \active\215612793\survey\drawing\1279	all sheets. 93v-spsk02,dwg
SKETCH & DE A 60 ACRE	TRACT C	F LAND			-		Stantec	· · · · · · · · · · · · · · · · · · ·
SECTIONS 32 SARASOTA C	OUNTY, I	FLORIDA	HIP 39 S., RA	NGE 20 E.,	(		6900 Professional Parkway East, Sarasota, FL 34240-8414 Phone 941-907-6900 • Fax 941-907-6910 Gertificate of Authorization #27013 • www.staniec.com Licensed Business Number 7666	
TASK 10002. 100	HJC	CHRED 8Y. RRC	CAC	215612793	SHEET 2	or 2	ORAWING HIDEX HO: A215612793—spsk02*	seg .